

Telephone (513) 695-1250 Facsimile (513) 695-2054

BOARD OF COUNTY COMMISSIONERS WARREN COUNTY, OHIO 406 Justice Drive, Lebanon, Ohio 45036 www.co.warren.oh.us commissioners@co.warren.oh.us

> TOM GROSSMANN SHANNON JONES DAVID G. YOUNG

GENERAL SESSION AGENDA

September 3, 2024

#1

Clerk—General

The Board of Commissioners' public meetings can now be streamed live at <u>Warren</u> <u>County Board of Commissioners - YouTube</u>

September 03, 2024

APPROVING REQUISITIONS AND AUTHORIZING THE COUNTY ADMINISTRATOR TO SIGN DOCUMENTS RELATIVE THERETO

BE IT RESOLVED, to approve requisitions as listed in the attached document and authorize Martin Russell, County Administrator, to sign on behalf of this Board of County Commissioners.

M. moved for adoption of the foregoing resolution being seconded by M. Upon call of the roll, the following vote resulted:

M M

Μ

Resolution adopted this day of 2024.

BOARD OF COUNTY COMMISSIONERS

Krystal Powell, Clerk

/kp

cc:

Commissioners' file

REQUISITIONS

DepartmentVendor NameFACPROLINE DEVELOPMENT INC

Description FAC ENTERPRISE SURVEILLANCE CA

Amount \$ 1,151,273.12 *RFQ/ contract in packet

9/3/24 APPROVED:

Martin Russell, County Administrator

CONSENT AGENDA* September 3, 2024

Approve the minutes of the August 20, 2024 and August 27, 2024 Commissioners' Meetings.

<u>PERSONNEL</u>

- 1. Hire Dylan Thomas, Melody Roth, Ella Riddiough, Lacie Decatur, and Matthew Stewart as Communications Operators within Emergency Services
- 2. Approve reclassifications of Michael Morris to Service Worker I within Facilities Management

GENERAL

- 3. Amend Resolution #24-0139 to include conditions of approval relative to the rezoning application of Mark and Connie Burton
- 4. Set the public hearing to consider amendments to the Warren County Subdivision Regulations
- 5. Authorize County Administrator or Deputy County Administrator to execute documents relative to the land acquisition agreement with Eric Fields
- 6. Certify delinquent Water/ Sewer accounts on behalf of W/S
- 7. Enter into contract with Proline Technology relative to the RFQ for the Warren County Enterprise Surveillance Camera System
- 8. Approve various agreements and addendums with various providers relative to home placement on behalf of Children Services
- 9. Enter into cooperative agreement with the Village of Harveysburg for the Maple Street Improvement Project
- 10. Authorize Sanitary or Senior Engineer to submit applications relative the Ohio Public Works Commission State Capital Improvement Programs
- 11. Acknowledge payment of bills
- 12. Approve performance bond releases for Pond View Estates and Legacy Landing in Clearcreek Township

<u>FINANCIALS</u>

- 13. Approve supplemental appropriation into Common Pleas, Lodging Tax, and Sheriff
- 14. Approve appropriation adjustments within Commissioners' and Telecommunications

*Please contact the Commissioners' Office at (513) 695-1250 for additional information or questions on any of the items listed on the Consent Agenda

FOR CONSIDERATION NOT ON CONSENT AGENDA

1. Waiving permit fees associated with the installation of a new digital sign for Bethany Baptist Church in Washington Township

NG WAIVIE PERMIT FEES ASSOCIATED WITH THE INSTALLATION OF A NEW DIGITAL SIGN FOR BETHANY BAPTIST CHURCH IN WASHINGTON TOWNSHIP

BE IT RESOLVED, to waive the permit fees associated with the installation of a new digital sign for Bethany Baptist Church located at 10156 U.S. Route 350 in Washington Township; and

BE IT FURTHER RESOLVED, that Bethany Baptist Church will be responsible for any surcharge that may be required by the State of Ohio.

M moved for adoption of the foregoing resolution being seconded by M. Upon call of the roll, the following vote resulted:

M M M

Resolution adopted this 3rd day of September 2024.

BOARD OF COUNTY COMMISSIONERS

Krystal Powell, Clerk

/kp

cc: Building/Zoning (file) Bethany Baptist Church (Tim Bradshaw)



Bethany Baptist Church | 10156 St Rt 350/PO Box 59 | Clarksville, OH 45113

August 23, 2024

Warren County Commissioners,

The Bethany Baptist Church would like to request a waiver of fee for building permits for installment of our new digital sign for our community. Our purpose for the new sign, in addition to our church announcements, will be for community relations including updates during inclement weather, road closures, school closings, etc. We are a 5013c non-profit organization with the State of Ohio.

Thank you for your help, as well as for your help that we have received at the zoning department.

Til He Comes Again,

stor Im Bradshaw

Pastor Tim Bradshaw Bethany Baptist Church 513-525-4831



Telephone (513) 695-1250 Facsimile (513) 695-2054

BOARD OF COUNTY COMMISSIONERS WARREN COUNTY, OHIO

406 Justice Drive, Lebanon, Ohio 45036 www.co.warren.oh.us commissioners@co.warren.oh.us

> TOM GROSSMANN SHANNON JONES DAVID G. YOUNG

BOARD OF COUNTY COMMISSIONERS WARREN COUNTY, OHIO

MINUTES: Regular Session - August 20, 2024

This is a summary of actions and discussions of the meeting. You may view this meeting through our YouTube Channel at <u>https://www.youtube.com/channel/UC1ELh0jGpXd4VV2DTgsuqPA</u> or by contacting our office.

The Board met in regular session pursuant to adjournment of the August 13, 2024, meeting.

David G. Young - present

Shannon Jones – present

Tom Grossmann - present

Krystal Powell, Clerk - present

Minutes of the August 13, 2024 meeting were read and approved.

24-1071	A resolution was adopted hiring Madelyn Buckley as a Fellow Student, part of the Child Welfare Fellowship Program, to work within Warren County Department of Job and Family Services, Children Services Division. Vote: Unanimous
24-1072	A resolution was adopted hiring Heather Sykora as an Assessment/Investigative Caseworker II within the Warren County Department of Job and Family Services, Children Services Division. Vote: Unanimous
24-1073	A resolution was adopted approving the end of 365-day probationary period and pay increase for Ray Dratt within the Warren County Building and Zoning Department. Vote: Unanimous
24-1074	A resolution was adopted approving the end of a 365-day probationary period and a pay increase for Mitchell Viars within the Water and Sewer Department. Vote: Unanimous
24-1075	A resolution was adopted approving a wage increase for Kelly Fiebig within the

24-1075 A resolution was adopted approving a wage increase for Kelly Flebig wa Warren County Department of Emergency Services. Vote: Unanimous

MINUTES AUGUST 20, 2024					
PAGE 2 24-1076	A resolution was adopted accepting the resignation of Emma Wilcox, Protective Services Caseworker II, within the Warren County Department of Job and Family Services, Children Services Division, effective August 30, 2024. Vote: Unanimous				
24-1077	A resolution was adopted cancelling the regularly scheduled Commissioners' Meeting of Thursday, August 22, 2024. Vote: Unanimous				
24-1078	A resolution was adopted declaring an emergency and waiving competitive bidding for the immediate replacement of the electrical switchgear at the Common Pleas Courts Building. Vote: Unanimous				
24-1079	A resolution was adopted approving emergency replacement of the air conditioning unit at the Todds Fork Lift Station. Vote: Unanimous				
24-1080	A resolution was adopted transferring a vehicle no longer being utilized to the Warren County Park Board. Vote: Unanimous				
24-1081	A resolution was adopted approving and entering into an education agreement with the University of Kentucky on behalf of Warren County Children Services. Vote: Unanimous				
24-1082	A resolution was adopted entering into a cooperative agreement with Butler County for the Butler-Warren Road/Dimmick Road/Irwin-Simpson Road Intersection Improvements on behalf of the Warren County Engineer's Office. Vote: Unanimous				
24-1083	A resolution was adopted entering into Classroom Training Agreement on behalf of OhioMeansJobs Warren County. Vote: Unanimous				
24-1084	A resolution was adopted entering into an agreement with Mobilcomm Inc on behalf of Warren County Telecommunications. Vote: Unanimous				
24-1085	A resolution was adopted entering into an agreement with Mobilcomm Inc on behalf of Warren County Telecommunications. Vote: Unanimous				
24-1086	A resolution was adopted entering into an agreement with Mobilcomm Inc on behalf of Warren County Telecommunications. Vote: Unanimous				
24-1087	A resolution was adopted entering into an agreement with Mobilcomm Inc on behalf of Warren County Telecommunications. Vote: Unanimous				
24-1088	A resolution was adopted authorizing acceptance of renewal quote from Buckeye Power Sales Co., Inc. on behalf of Warren County Telecommunications for Tower Site Services. Vote: Unanimous				
24-1089	A resolution was adopted approving Change Order No. 2 to the contract with KT Holden Construction, LLC for the Socialville Transmission Water Main – Contract 3 Project, Purchase Order No. 23002585. Vote: Unanimous				

PAGE 3	
24-1090	A resolution was adopted acknowledging payment of bills. Vote: Unanimous
24-1091	A resolution was adopted approving a street and appurtenances (including sidewalks) bond reduction for Kensington Development Company of Ohio, LLC for completion of improvements in Losh Landing North, Section 2 situated in Deerfield Township. Vote: Unanimous
24-1092	A resolution was adopted approving a street and appurtenances (including sidewalks) bond reduction for Kensington Development Company of Ohio, LLC for completion of improvements in Losh Landing, Section 3 situated in Deerfield Township. Vote: Unanimous
24-1093	A resolution was adopted approving a street and appurtenances bond release for HT Crossing LLC for completion of improvements in Pond View Estates, situated in Clearcreek Township. Vote: Unanimous
24-1094	A resolution was adopted approving Vicki Lane and Millpond Lane in Pond View Estates for public maintenance by Clearcreek Township. Vote: Unanimous
24-1095	A resolution was adopted accepting an amended certificate and approving a supplemental appropriation for Grants Administration Fund #2261. Vote: Unanimous
24-1096	A resolution was adopted approving operational transfer from Commissioners Fund #11011112 into Human Services Fund #2203. Vote: Unanimous
24-1097	A resolution was adopted accepting an amended certificate for the Roachester Cozaddale Road Bridge #52-4.02 Rehabilitation Project Fund and approving a supplemental appropriation and a cash advance into Fund #4459. Vote: Unanimous
24-1098	A resolution was adopted approve appropriation adjustment within Children Services Fund #2273. Vote: Unanimous
24-1099	A resolution was adopted approving an appropriation adjustment within Economic Development Fund #11011116. Vote: Unanimous
24-1100	A resolution was adopted approving an appropriation adjustment within Common Pleas Court Fund #11011223. Vote: Unanimous
24-1101	A resolution was adopted approving an appropriation adjustment within Common Pleas Court Fund #11011223. Vote: Unanimous
24-1102	A resolution was adopted approving an appropriation adjustment within Telecommunications Department Fund #11012810. Vote: Unanimous
24-1103	A resolution was adopted approving requisitions and authorizing the County Administrator to sign documents relative thereto. Vote: Unanimous

- 24-1104 A resolution was adopted to approve Union Village Special District #3A PUD Stage 2 in Turtlecreek Township subject to conditions. Vote: Unanimous
- 24-1105 A resolution was adopted to approve Southwest Golf Ranch PUD Stage 2 in Union Township subject to conditions. Vote: Unanimous

DISCUSSIONS

On motion, upon unanimous call of the roll, the Board accepted and approved the consent agenda.

ADMINISTRATIVE HEARING

UNION VILLAGE SPECIAL DISTRICT #3A PUD STAGE 2 IN TURTLECREEK TOWNSHIP

The Board met this 20th day of August 2024, in the Commissioners' Meeting Room, for the administrative hearing to consider the application for the Union Village Special District #3A PUD Stage 2 in Turtlecreek Township.

Commissioner Young opened the hearing and requested Krystal Powell, Clerk of Commissioners, identify for the record when the site was posted with signage stating the site would be subject to a public process, how and when the written notice of this hearing was sent to the Applicant and all owners of property within 500 feet from the parcel lines of the site subject, and how and when the administrative hearing was advertised.

Commissioner Young then proceeded to administer the oath to anyone desiring to give testimony during this administrative hearing.

Cameron Goschinski, Regional Planning Commission, presented the attached PowerPoint presentation outlining the property address, parcel size, and current zoning of the land. Mr. Goschinski further stated the applicant is proposing the construction of a 6,372 square foot convenience store with a 10-pump gas station.

There was discussion relative to the existing 17.8-acre environmental covenant area located on the subject site.

Mr. Goschinski stated the area will remain undeveloped and will become a conservation area.

JR Anderson, applicant, stated he is currently under contract to buy eight (8) acres of the existing parcel and will return in the future to purchase the three (3) remaining lots of the parcel. He further stated the aforementioned 17.8-acre portion of the parcel is staying within ownership of Otterbein Homes.

There was discussion relative to traffic impact, water run-off, and lighting issues as a result of constructing the proposed convenience store.

Upon further discussion, the Board resolved (Resolution #24-1104) approving the Union Village Special District #3A PUD Stage 2 in Turtlecreek Township subject to conditions.

ADMINISTRATIVE HEARING

SOUTHWEST GOLF RANCH PUD STAGE 2 IN UNION TOWNSHIP

The Board met this 20th day of August 2024, in the Commissioners' Meeting Room, for the administrative hearing to consider the application for the Southwest Golf Ranch PUD Stage 2 in Union Township.

Commissioner Young opened the hearing and requested Krystal Powell, Clerk of Commissioners, identify for the record when the site was posted with signage stating the site would be subject to a public process, how and when the written notice of this hearing was sent to the Applicant and all owners of property within 500 feet from the parcel lines of the site subject, and how and when the administrative hearing was advertised.

Commissioner Young then proceeded to administer the oath to anyone desiring to give testimony during this administrative hearing.

Ryan Cook, Regional Planning Commission, presented the attached PowerPoint presentation outlining the property address, parcel size, and current zoning of the land. Mr. Goschinski further stated the applicant is proposing the construction of a 15,940 square foot indoor recreational facility and the addition of golf driving range bays.

Craig Abercrombie, Civil Engineer, stated that a traffic study has been conducted and they plan to start construction in late 2024.

Upon further discussion, the Board resolved (Resolution #24-1105) approving the Southwest Golf Ranch PUD Stage 2 in Union Township subject to conditions.

Driscoll Gibbs, Clearcreek Township resident, presented on an on-going flooding issue of his property that is a result of modifications to surrounding property by his neighbor.

Bruce McGary, Assistant Prosecuting Attorney, cited the property address and stated the county has no rights to resolve the issue.

Martin Russell, County Administrator, stated he has worked with both the Warren County Soil and Water Conservation District and the Warren County Engineer's Office to address Mr. Gibbs' concern. He further stated the water flow is appropriate for the area and is a private matter within the surrounding property owner.

Upon further discussion it was determined the county has no responsibility, as it is a civil matter and the complainant will have to seek legal counsel.

Upon motion the meeting was adjourned.


David G. Young, President

Tom Grossmann

Shannon Jones

I hereby certify that the foregoing is a true and correct copy of the minutes of the meeting of the Board of County Commissioners held on August 20, 2024, in compliance with Section 121.22 O.R.C.

Krystal Powell, Clerk Board of County Commissioners Warren County, Ohio

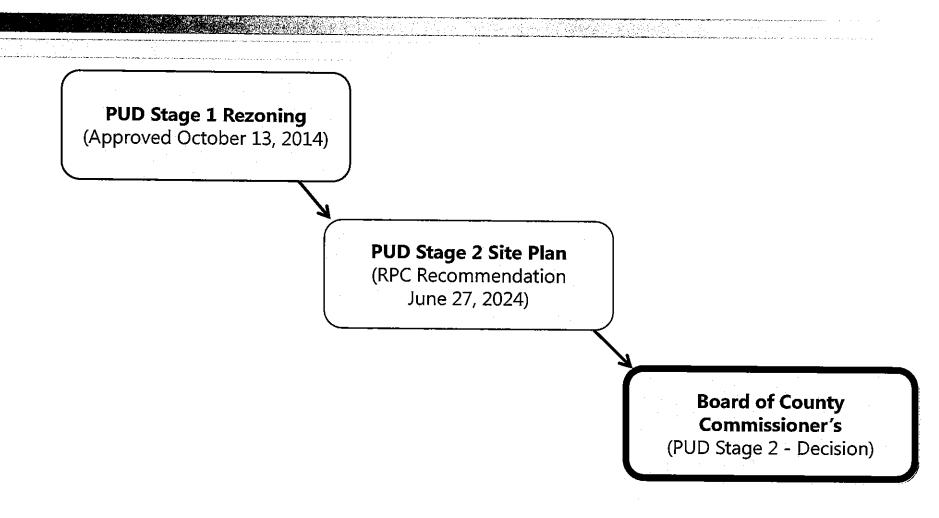


Union Village Special District #3A PUD Stage 2

Turtlecreek Township

Prepared for the Board of County Commissioners Date: August 20, 2024

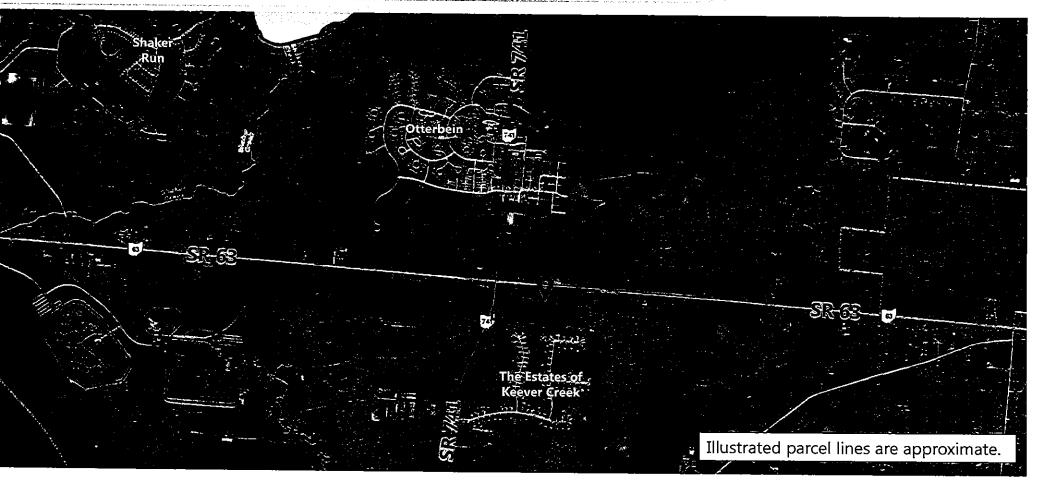
SUBDIVISION REVIEW PROCESS



GENERAL INFORMATION

Applicant	Jeffrey R. Anderson				
Property Owner	Otterbein Homes, Inc.				
Site Address	0 State Routes 741 & 63				
Parcel Size	32.535 acres of a 52.1626-acre parcel				
Proposed Lot Area	2.043 acres				
Current Zoning	PUD (Planned Unit Development) – Special District 3				

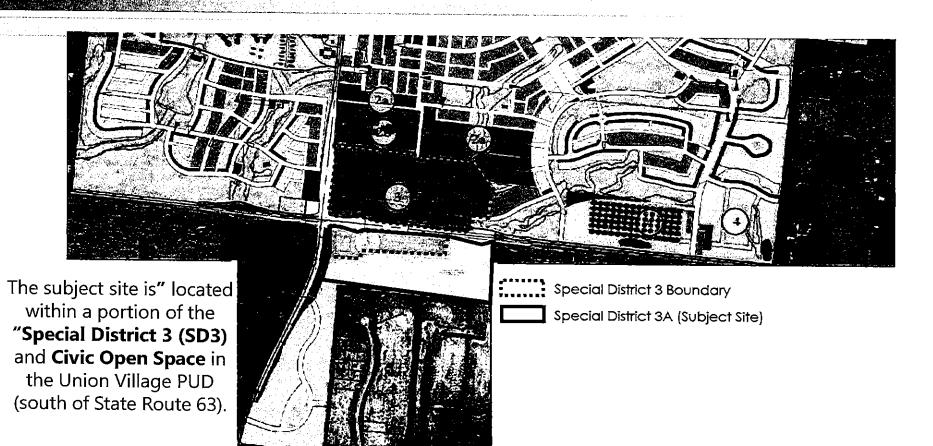
Vicinity Map



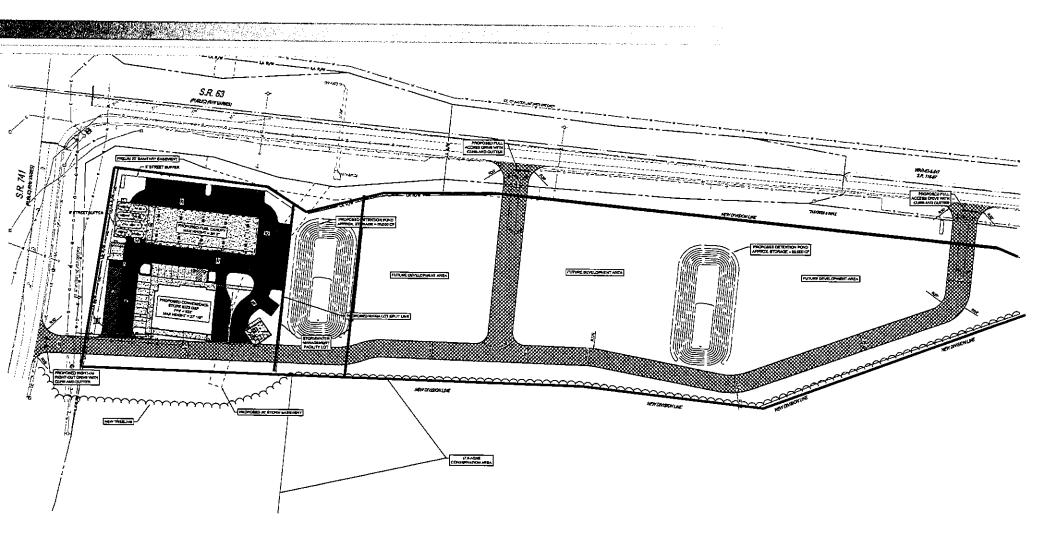
Site Aerial

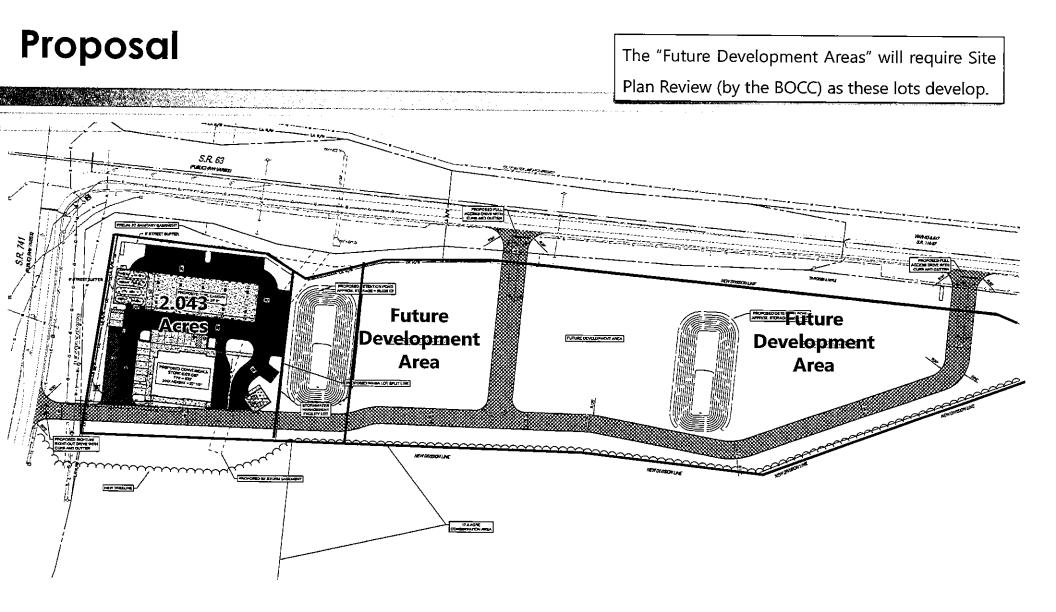


Union Village Regulating Plan

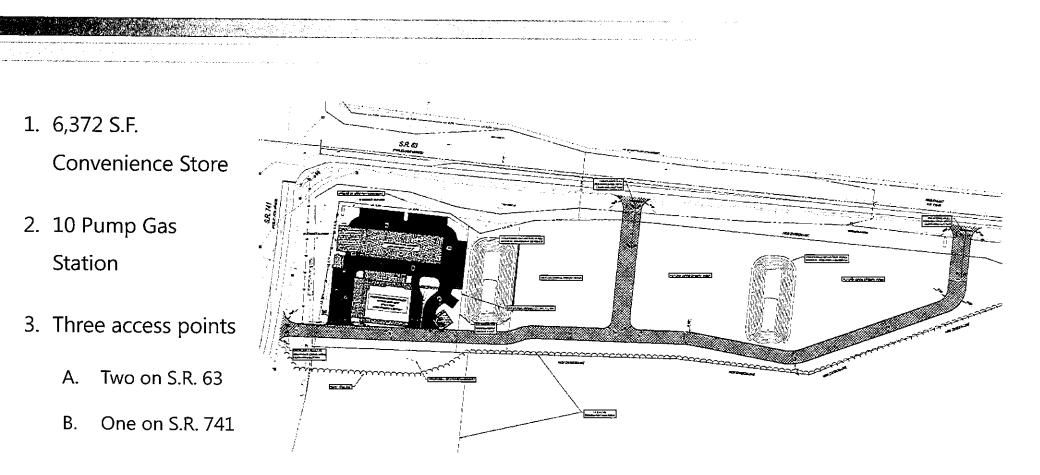


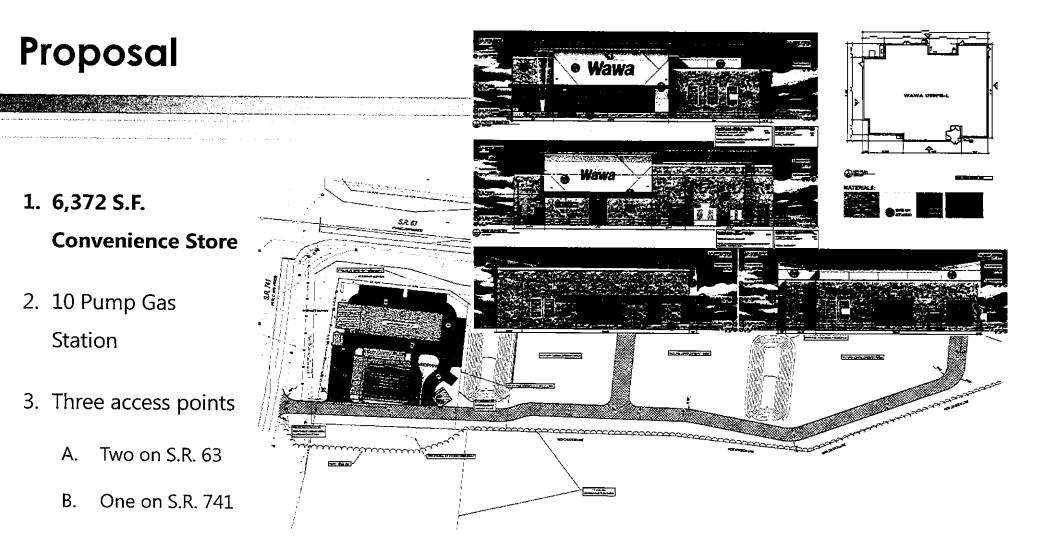
Proposal



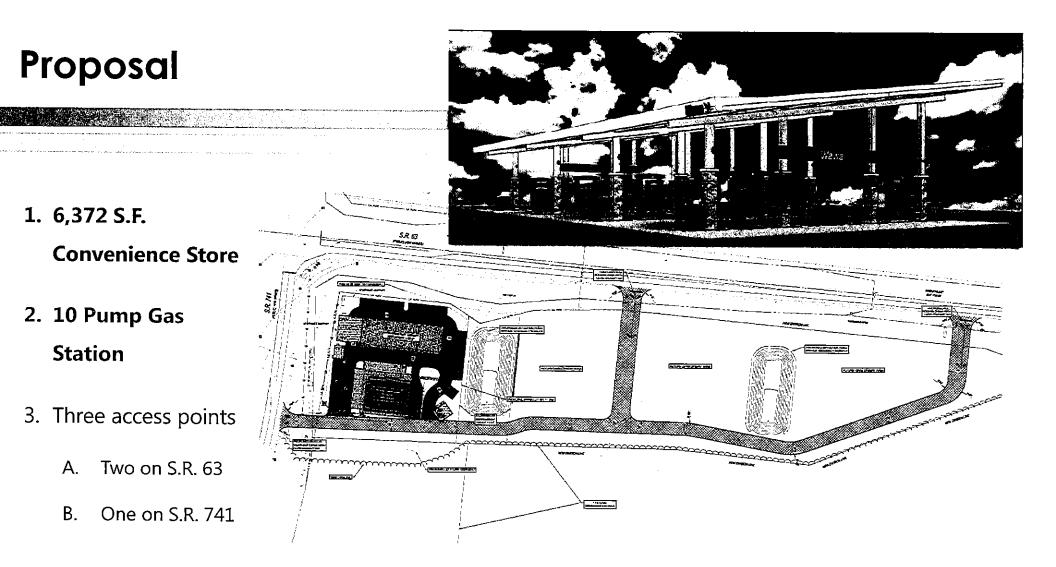


Proposal

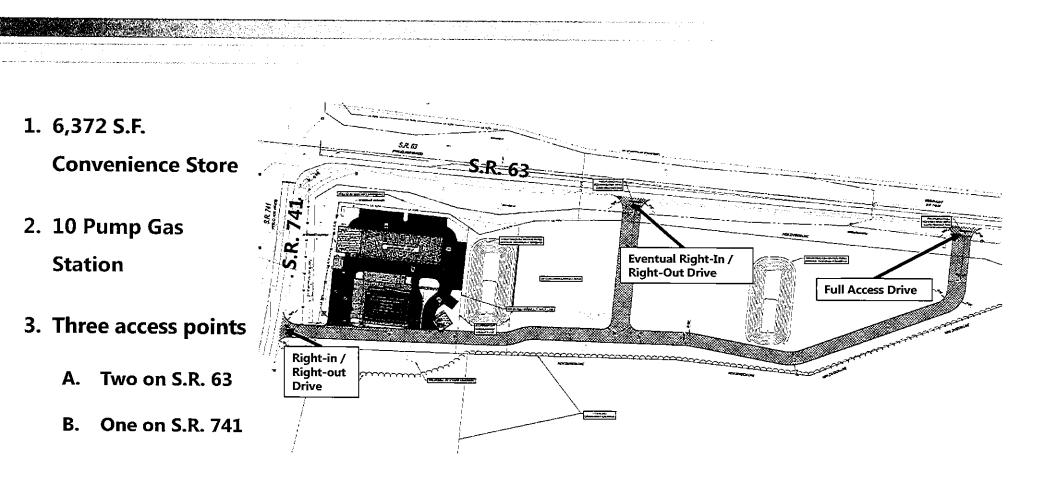




...



Proposal

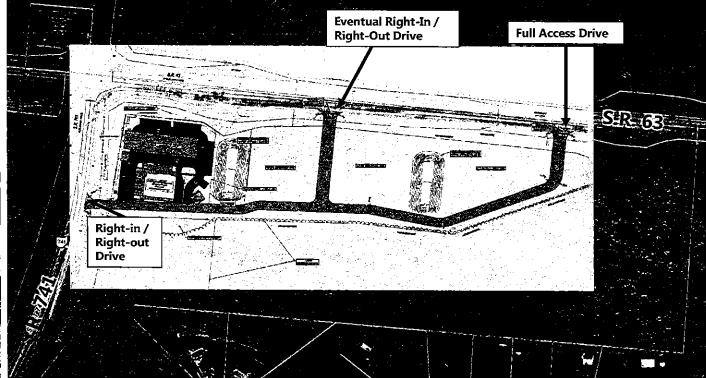


Proposal

Access points:

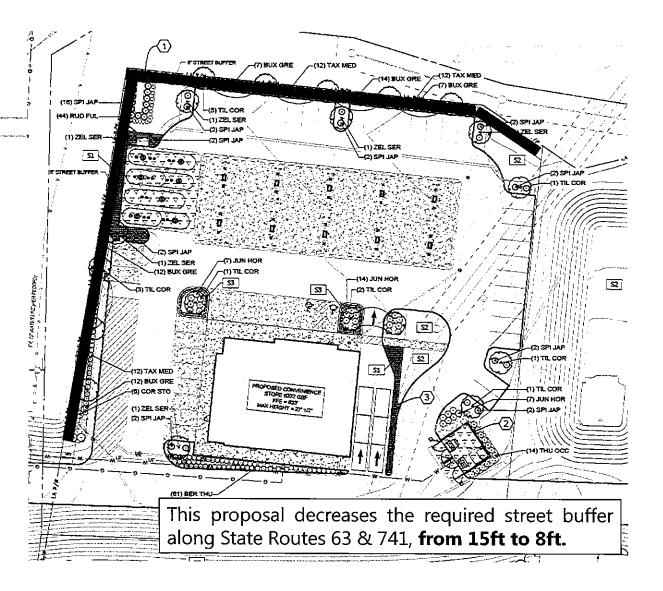
- A. Two on S.R. 63
- B. One on S.R. 741





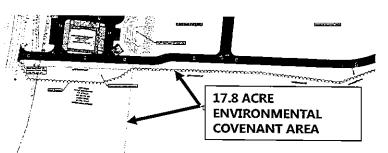
Buffers & Landscaping

- 8-foot street buffer along
 State Route 63
- 8-foot street buffer along
 State Route 741
- Dumpster screened through fencing and evergreen



Environmental Features

- Heavily wooded throughout subject site
- A 17.8-acre environmental covenant area (existing)



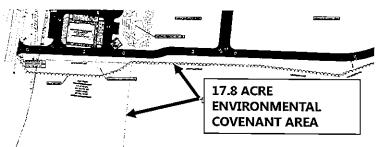


Environmental Features

Adding additional

conservation area over the environmental covenant area.



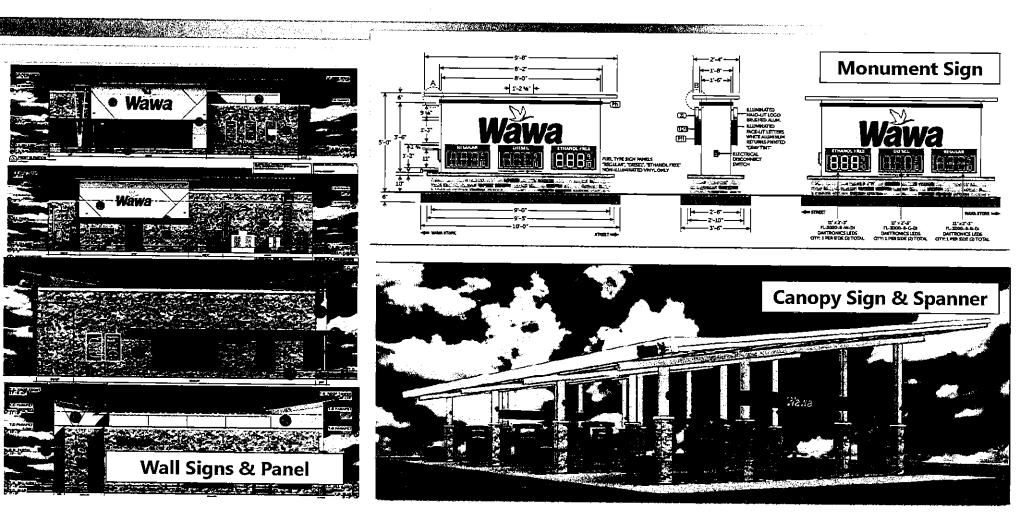


Environmental Features

• Stream through the property (Station Creek)



Signage



Staff recommends <u>approval</u> of the Union Village Special District 3A PUD Stage 2 to the Warren County Board of Commissioners, subject to the following conditions:

- 1. All plans and proposals from the applicant shall be made conditions of approval unless modified by one of the following conditions.
- 2. Compliance with the Warren County Rural Zoning Code, the Warren County Subdivision Regulations, PUD Stage 1, and the Union Village PUD Standards.
- 3. An Erosion and Sediment Control Plan shall be submitted to, and approved by the Warren County Soil & Water Conservation District prior to earth-moving activities.

4. All proposed common open spaces and improvements, and maintenance of such areas are ensured through an appropriate legal instrument. An infrastructure maintenance program (i.e. "sinking fund") shall be established for all stormwater facilities.

5. Compliance with the lighting, landscaping, and signage standards of the Union Village PUD Stage 1 standards.

6. Fire hydrant locations shall be approved by the Turtlecreek Township Fire Department.

- 7. Compliance with the requirements of the Warren County Water & Sewer Department regarding water service. Any upgrades necessary to support the development shall be installed by the developer.
- 8. Compliance with the requirements of the Butler County Water & Sewer Department regarding sewer service. Any upgrades necessary to support the development shall be installed by the developer.

- 9. The internal driveways and traffic circulation shall be reviewed and approved by the Warren County Engineer's Office. The site's internal driveway improvements shall be installed prior to the zoning permit application.
- 10. Compliance with the requirements of the Ohio Department of Transportation (ODOT). All proposed access points shall be approved by ODOT and ODOT shall determine whether each access point is full access or limited access and at what point an access shall become limited access. Any improvements deemed necessary by ODOT or the Warren County Engineer's Office shall be installed by the developer. A traffic impact analysis shall be done prior to PUD Stage 3.
- 11. At Final Plat review, the applicant shall dedicate the required right-of-way along State Route 63 and State Route 741, in accordance with the approved PUD Stage 2 Site Plan.

12. Submit an updated site plan illustrating:

- a. The "Preserve Area for Environmental Covenant" as a conservation area.
- b. The internal circulation be labeled as private drives, identifying the access drive classification.
- c. The stormwater management facility located on a separate lot.
- d. An updated landscaping plan to illustrate the correct symbology for evergreen trees and details of the dumpster fencing.
- 13.Building materials of the convenience store and gas canopy shall be similar to the submitted elevations and approved by the Warren County Zoning Inspector.

		and a second
1	and the second	
••• •••••• •		the state of the second state of the state of the state of the second state of the sec
	· ·	

Backup Slides

Property Ownership – Otterbein Home



Site Photos – From Oxon Pass



Site Photos – From Oxon Pass

.

. .

Warren County Rural Zoning Code

Section 1.303.6 Site Plan Review Criteria

- **1.303.6 Review Criteria:** The site plan review is conducted to determine anticipated impacts on the public health and safety, as well as the public convenience, comfort, prosperity, or general welfare, as applicable. The factors to be considered and weighed by the Approving Authority include but are not limited to the following, but no single factor controls in making a decision, nor must all of the factors support the decision:
- A. <u>Adequacy of Information and Compliance with Zoning Code:</u> The plan contains the Code required information and is presented in an understandable manner that provides an accurate description of the proposed development, structure(s), site improvements and impacts. The plan complies with all applicable requirements of the Zoning Code pertinent to the proposal.
- **B.** <u>Design Layout Sufficiency and Sensitivity:</u> The design components proposed and used are considered sufficient and sensitive to site topography, drainage, parcel configuration, adjacent properties, traffic operations, adjacent streets and driveways, pedestrian access and the type, size and location of buildings.
- C. <u>Design Character, Operational Compatibility, and Coordination</u>: The appearance and design character of the proposed development and all corresponding operational activities are considered compatible and coordinated with surrounding, existing, and planned developments. The proposed structures must also be identified as a primary or secondary and must be coordinated to function with the internal operations of the site.

Warren County Rural Zoning Code

Section 1.303.6 Site Plan Review Criteria

- **D.** <u>Preservation of Significant Features:</u> The plan preserves: architecturally, historically and/or culturally significant buildings; wetland, floodplain, streams, aquifer recharge areas; soils areas with severe limitations for use; steep slopes; and tree lines, hedgerows, wooded areas, and trees that are determined valuable to retain.
- **D.** <u>Pedestrian Access and Circulation</u>: The plan proposes provision of pedestrian circulation and access. Determination of adequacy is based on such provisions being designed to be safe, comfortable, compatible, connected, conflict-free, and compliant with applicable ADA regulations.
- E. <u>Vehicular Access and Circulation Streets</u>: Driveways, parking aisles, and other related elements designed for vehicle access and circulation demands are determined sufficient per evaluation by the Warren County Engineer and Fire/EMS department. These elements are evaluated for safety and function.
- F. <u>Parking and Loading</u>: Off-street parking and loading provisions are determined sufficient based upon the proposed number, size, location, and arrangement of parking spaces and provisions for shared-parking and for compliance with Article 3, Chapter 3 Parking, Loading, and Circulation Standards.

Warren County Rural Zoning Code Section 1.303.6 Site Plan Review Criteria

- H. Landscaping and Screening: Evaluated based on the design and effectiveness of landscaping/building material to screen and mitigate negative visual impacts and for compliance with Article 3, Chapter 4 Landscaping and Screening Requirements.
- **I.** <u>Exterior Lighting</u>: Evaluated for compliance with Article 3, Chapter 5 Lighting Requirements and Standards. (J) Signage: Evaluated for compliance with Article 3, Chapter 6 Signage Standards and Requirements.
- J. <u>Public Service Impact</u>: The impact to public services facilities Exterior Lighting: Evaluated for compliance with Article 3, Chapter 5 Lighting Requirements and Standards.
- **K.** <u>Signage:</u> Evaluated for compliance with Article 3, Chapter 6 Signage Standards and Requirements. Public Service Impact: The impact to public services facilities and utilities for water, sanitary sewer, natural gas, electricity, telephone and cable, roadways, police, fire and EMS protection, sidewalks, bikeways, and public schools are evaluated in terms of their capacity to accommodate the proposed development.
- L. <u>Stormwater Drainage Stormwater Management Plan</u>: Evaluated based on the quantity and quality of runoff, impact on upstream or downstream property, and a maintenance plan, to the approval of the Warren County Engineer and the Warren County Soil and Water Conservation District.

Warren County Rural Zoning Code Section 1.303.6 Site Plan Review Criteria

- M. <u>Soil Erosion and Sediment Control</u>: The plan provisions for minimizing soil erosion during development and preventing sedimentation during and after development are determined acceptable per evaluation by the Warren County Soil and Water Conservation District.
- N. <u>Emergency Access and Service Facilities and Public Safety</u>: The plan provides for emergency access and service facilities (fire lanes, hydrants, and suppression supply connections) within the site as determined necessary per evaluation by the Fire/EMS department of jurisdiction in conjunction with the Warren County Building Department. The proposed development does not pose a threat to public safety.
- **O.** Building Design: Building design is found harmonious in character with the surrounding area with regard to scale, mass, and orientation.
- P. <u>Compliance with Public Health and Safety</u>: The application must provide plan of procedures to mitigate nuisances to surrounding areas such as, but not limited to odors, excess noise, and/or unsanitary operations. Any externalities must be with the realm of public health, safety, and wellness.

Warren County Rural Zoning Code Section 1.305.6 PUD Stage 2 Review Criteria

1.305.6 (B) A PUD Stage 2 Preliminary Site Plan, for the area proposed to be developed, shall be developed in conformance with the approved PUD Stage 1 21 Development Plan and in accordance with the approved PUD Stage 1 standards. In addition to the Site Plan review criteria of Section 1.303.6 (B) through (P), the decision to approve a PUD Preliminary Site Plan shall be based on, but not limited to, the following:

- (1) Compliance with all applicable regulations of the Zoning Code; the PUD Stage 1 zoning, the Warren County Subdivision Regulations; and conformity to the approved Concept Plan;
- (2) Proposed public improvements are found acceptable by the approving authority and are bonded as deemed necessary;
- (3) All proposed private aspects and provisions for vehicular access, parking, loading, and circulation; pedestrian access and circulation; essential services in the form of utilities or other facilities; drainage runoff and soil erosion control; landscaping, lighting, signage, and open space; building or other structure size, type, location, use, operation, maintenance, and site impervious surface coverage; and any other items or considerations applicable to PUD site planning, development, and use are found sufficient per discretion of the BOCC;
- (4) The phasing of each individual section or sub-section of the PUD results in a functionally complete section; and,
- (5) Provisions are made to protect, preserve, and incorporate: any existing architecturally and/or historically and/or culturally significant buildings; wetland, floodplain, streams, aquifer recharge areas; soils areas with severe limitations for use; steep slopes; and tree lines, hedgerows, wooded areas, and trees that are determined valuable to retain.

Turtlecreek Township

Review Department Comments

"The Board of Trustees of Turtlecreek Township, the Fire Chief and the Road Supervisor have reviewed the Union Village Special District 3A PUD Stage 2 plans. The Fire Chief would request there be an additional fire hydrant near the fire department connection location and that the facility maintain an electric vehicle fire suppression blanket at all times."

57 3 3 1 1		
Turtlecreek	MR, DAMES VANDEGRIJT MR, DAMEL JONES MR, JONNTHAN SAMS MS, AMANDA CHILDERS	TRUSTEE TRUSTEE TRUSTEE FISCAL OFFICER
June 11, 2024		
Warren County Regional Planning Attn: Ryan Cook 406 Justice Drive Lebanon, Ohio 45036		
Re: Union V	Illage Special District 3A PUD Stage 2	
Dear Mr. Cook		

The Board of Trustees of Turtlecreek Township, the Fire Chief and the Road Supervisor have reviewed the Union Village Special District 3A PUD Stage 2 plans. The Fire Chief would request that there be an additional fire hydrant near the fire department connection location and that the facility maintain an electric vehicle fire suppression blanket at all times.

The Board of Trustees of Turtlecreek Township would like to thank you for submitting the Union VIIIage Special District 3A PUD Stage 2 plan for review.

ádnathan D. Sams. Board of Trustees Turtlecreek Township Chairman



Warren County Zoning Review Department Comments

				 n an	
· · · ·					

"Based on a review of the 63 & 741 – WAWA Stage II Submittal	From: Sent: To: Cc: Subject:	Dratt, Ray Monday, June 17, 2024 1:50 PM Goschinski, Cameron Tegtmeier, Michelle R.; Hill, Brooke M. RE: 63 & 741 - Wawa Stage II Submittal
documents, a preliminary	Cameron,	
Warren County Zoning approval	Based on a review of the 63 & is granted.	741 – WAWA Stage II Submittal documents, a preliminary Warren County Zoning approval
is granted."	Ray	

Ohio Department of Transportation

Review Department Comments

"We just approved of their MOU for their TIS for this

site. We have not seen the traffic impact study yet to determine what roadway improvements will be needed. It should be noted for this application once the development of the north side open up, it is anticipated that a signal will be warranted at the east most driveway shown in their plans. At that time, the western driveway will be converted to a RI/RO at the developer's cost."

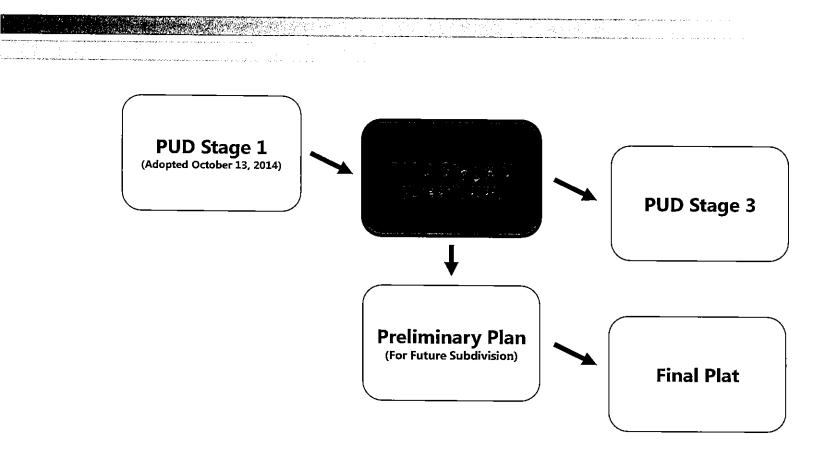
Ryan,

We just approved of their MOU for their TIS for this site. We have not seen the traffic impact study yet to determine what roadway improvements will be needed. It should be noted for this application that once the developments on the north side open up, it is anticipated that a signal will be warranted at the east most driveway shown in their plans. At that time, the western driveway will be converted to a RI/RO at the developer's cost.

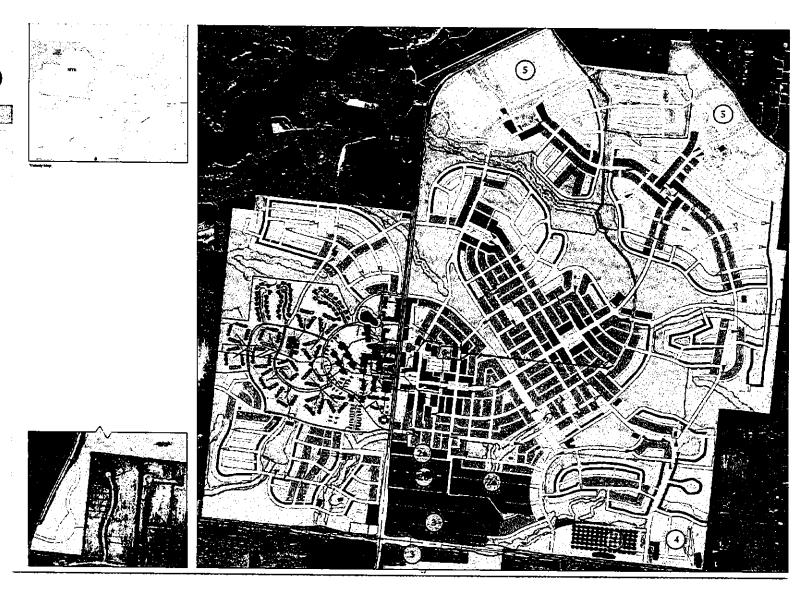
Thanks, Dustin Williams Transportation Technician 505 S SR-741 Lebanon, OH 45036 D:513-933-6576 C:513-615-4033 Dustin.williams@dot.ohio.gov



Union Village PUD Process

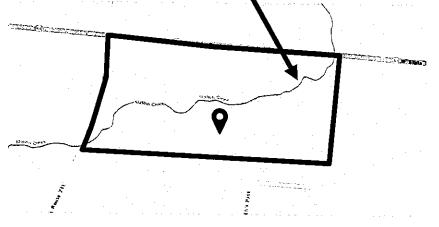



Union Village Regulating PUD



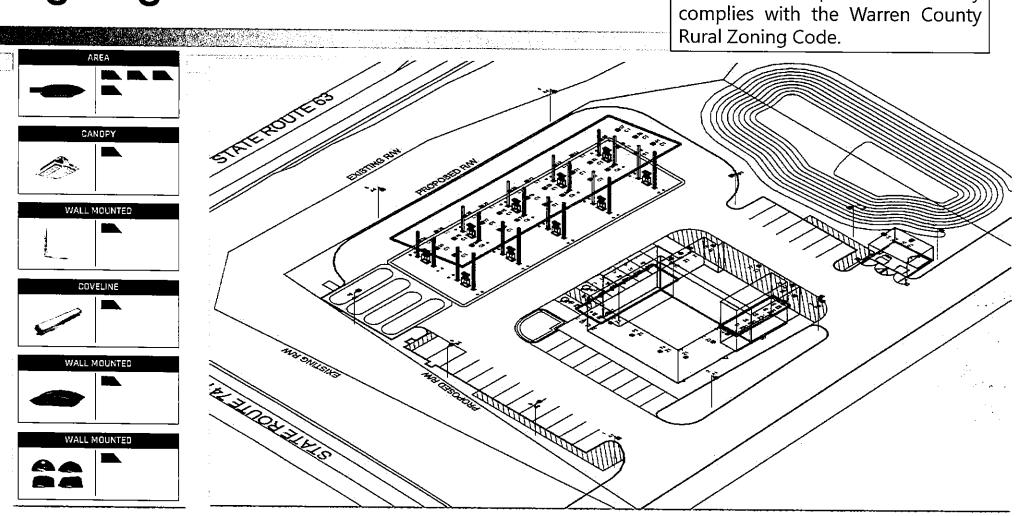
Environmental Features

- Steep slopes along southern boundary
- Existing stream to be piped under site.
- Station Creek runs along east-west
 property lines





Lighting



The submitted photometric study

Union Village PUD Stage 1 PUD Stage 2 Stage 3 and Subdiv

PUD Stage 2, Stage 3 and Subdivision Review Process

Standards for "Special Districts" may be added and/or amended at Stage 2.

PUD STAGE 2, STAGE 3 AND SUBDIVISION REVIEW PROCESS

PUD Stage 2

(Approved by BOCC)

- Stage 2 includes all details show at Stage 1 in addition to the following:
 - Stage 2 is a general subdivision plan.
 - It shows undimensioned proposed parcel lines, undimensioned and semi-conceptual locations for stormwater detention basins.
 - It does not show commercial building footprints.
 - It shows a more detailed road layout and trail/sidewalk connections.
 - Establishes criteria for determining major and minor amendments.
 - Each Stage 2 will show all previously approved sections.
 - Standards for "Special Districts" may be
 - added and/or amended at Stage 2.
 - "Major" modifications to the Stage 1 PUD may be reviewed concurrently with Stage 2.

Warren County Rural Zoning Code Parking Space Definition

Parking Space: An area of a parking lot designated for the parking of a

single motor vehicle (see parking lot and parking space, handicapped).

Parking Space, Handicapped: A parking space sized and maintained with permanent signage and markings for use by the handicapped, in conformance with the requirements of the Americans With Disabilities Act (Public Law 101-336), as amended

Union Village PUD Stage 1 Special Districts 3 & 4 Standards

والمراجع والمرجورة الاسترجاب المتحارين وجروبة مستورك المتحد مستعرضه كمر ستناصف

SPECIAL DISTRICTS 3 & 41 REGIONAL COMMERCIAL

Perpose and Intent:

The Purpose and Inters for Special Districts 3 and 4, Regional Commercial is to provide an expanded mage of commercial uses might not a readily conform to the predestrian-friendly design requirements of the more walkable community types that comprise Union Village. The proximity of these districts will enable cary patronace by those in Union Village while accommodating the amomobile traffic (and parking) demands of the succounding region. This is essential as the success of the preparaderance of these uses will rely on the support of the broader

Special Districts 3 & 4 seek to provide Union Village with a broader maps of goods and services than Can be accommodated with the wallable minud-use neighborhoods. The uses will used to have a higher parking demand or other requirements that might compromise the wallability of the neighborhood but would nevertheless be advantageous to have in close proximity. The intent is that these Special Districts would be easily accomible from Union Village neighborhoods using predominantly neighborhood streets and paths. At the same time, it is expected that the motion of user within these Special Districts is dependent upon the paironage of those from the greater region. Thus, these Special Districts shall be readily accessible to routes 63 and 741 and adequate (though not necessarily abundant) parking shall be orovided.

Uses Permitted

- All allowable land uses within the Community Commercial Business Zone (B2) as indicated in the Warren County Rund Zoning Code
- All uses described as "Open Residential Open Lodging, Open Office, Open Retail, Open Civic or Open Institutional" in the PUD Zoning Standards Uges.
- a edi a...
- Tattoo & Body Piczeing Parlor
- Pawa Shop
- Commercial Stable
- Nuncry
- Automobile Fueling Station
- · Automobile Oil Change, Lube, Light Service
- · Automobile Body Repair Shop
- Automobile General Repair Automobile and/or Truck Washing Facility
- Paint Mixing & Sourcing Facility
- Plastic & Rubber Products Manufacture
- Similar User: For a proposed use not fated herein, a Variance or a Minor Modification may be imped as described elsewhere in these

PUD Zoning Standards.

SPECIAL DISTRICTS 3 & 41 REGIONAL COMMERCIAL (CONT.)

Thomashfama

These Special Districts shall be planned in a pattern of streets and blocks that is an extension of the thoroughtave network of Union Village. The proposed oroughfares within these Special Dispices shall include direct internal connections to Union Village as well as provide for additional femare connect To that end, the thoroughfares in these SDs shall be designed as much like the thoroughfares in the PUD Zoning Standards Thoroughfares as reasonably fearble. At a minimum, underground utilities, lights, trees, sidewalks, etc., shall follow the pattern of the thoroughfare network leaving parking loss largely free of obstructions to future infill development. In places where the thoroughfares are not intercepted by drive aisles, on-street parking should be provided. Sidewalks, or least 8 feet in width, shall be provided along facades and between all entrances and all other adewalks, Sidewalks shall maintain a clear predestrian zone of 8 feet in width

Parking

Parking lots will generally occupy a "block" bounded by thoroughines designed as described above. The parking blocks are to be conceived as "bolding uses" which could be remained for potential future development. However, at present they will be necessary as parking to serve the proposed uses. These parking blocks should be no wider than 250° from more of double-load, head-in mriting) by 600° or so in length (a typically block and). Bigger blocks could be considered with a proposal for how they might remonably be remofitted into smaller blocks in the fature with little or no change to infrastructure such as lights, over, indexalles, etc. To the extent reasonable, parking lots should be designed for dual uses such as farmers marken, haskerball tournaments, fain, Christmas tree sales, and the like. This success that the me of curbs wheel stops, ex. requires consideration beyond simply that of the car.

Landscoping shall include tree-lined thoroughtares as part of the thoroughfare network. Planting strips containing these trees should be planted with grass where pedestrians are likely to cross, hedges where it is unsafe for pedestrians to cross, and, ground cover and/or shrahs elsewhere. Landscaping should be used to minimize the visibility of and/or enhance the appearance of the parking loss from SR 63 and 741

Lighting shall be sufficient for pedestrians, biryclists, automobiles to use the parking lot arfely. All fixtures shall be dark-slices friendly and not allow light to spill acress the property lines.

The parking requirements of the Warren County

SPECIAL DISTRICTS 3 & 4: REGIONAL COMMERCIAL (CONT.)

Code shall apply less a 15% reduction justified by the primimity of and accessibility to the wallable computation surrounding them.

Urban Standards

Building placement, whether principal buildings or our parcel buildings, should:

- · reinforce the network of thoroughfares and parking blocks previously described, facilitate and support walkability where this is likely to occur. Pedestrian activity along SR 63 scenas unlikely, therefore, it should not
- be expected that building would be placed in close proximity to SR 63 for that reason. shape common gathering spaces such as squares and plazas. Such squares and plazas
- should be furnished, be and landscaped to facilitate their use and enhance community intermetion.

The primary facade and the primary building cotrance shall face a thoroughtare, square or plana.

All facador of a given building shall be of the same materials and detailing. Elevations of the same building shall be compatible with the facades but the level of detail may be simplified. Buildings with all sides equally visible should have similar materials and domining on all sides.

Architectural Standards

The architectural design of buildings within each Special District should be harmonious and remnore a common character. Thenace restrations, commercial change, and other franchine- structures may need to adjust some aspects of their standard amhitectural model to support this more important intent.

All facador of a given building shall be of the same materials and detailing. Elevations of the same building shall be compatible with the facades but the level of detail may be simulified. Buildings with all sides equally visible should have similar materials and detailing on all sides,

The primary building summer shall be clearly discomposed with a higher level of detail and a portice, canour or other cover.

Wells of one-story commercial buildings enfronting thoroughteres should be 50% glazing between 2' and 12' above the adjacent advaulle elevation. This glazing shall be clear, not sinted, and offer views a minimum of 20' into the depth of the building. For single senann occupying over 200" of continuous frontage this requirement shall apply for the first 200° of frontage and may be reduced by half for the remaining frontage.

Mixed-one and office buildings shall follow the

prior to the addition of the sign.

Permitted Signs include the following:

One Entrance Monument Sign or Entrance Wall Sign is be permitted at each development en-© 2014 Macazan Waranan Amanaran man Son consequal purpose unit; (103 Union Village, printer date: 1014 Oct 23

SPECIAL DISTRICTS 3 & 4 REGIONAL COMMERCIAL (CONT.)

swhitectural requirements of buildings in the TS

Pitched coofs should be simple shapes. Flat soofs should have parapet walls scaled to the height of the elevation and millicient to conceal most rootmounted equipment, Equipment not concealed by a parapet wall may need to be screened by a separate enclosure. If so, this enclosure should be as understated and incompletoous as possible. Equipment should be placed on the roof in the least compicuous location possible.

Building unterials:

Permitted building susperials include these in the Union Village Architectural Sundards. Split face and decountive concrete block may be med as a base or foundation material on facades and for elevations.

Signages

The following principles shall control the computations of sign area and sign height.

Sign area. The area of a sign face shall be computed by means of the smallest square, circle, rectangle, mangle, or combination thereof that shall encompass the extreme limits of the writing, represearching, emblem, or other display together with my material or color that is an integral part of the background of the display or used to differentiate the sign from backdrop or structure against which it is placed. This area does not include supporting framework, bracing, or decorative fence or wall unless such structural support is determined by the Course Zoning Inspector to constitute an integral part of the sign design or is determined to be designed to attract attention. Signs may have two faces, but no more. Two signs placed back to back and part of the same sign structure, the sign area shall be computed by the measurement of one of

the faces. Window Area. Where the sign area is based on the total window area, the window area shall be cal-

culated as the total area of shar windows on the building fromage.

Sign Height. The height of a non shall be computed as the distance from the average natural ande at the base of the sign or support structure to the top of the highest asached component of the sign, A treesanding sign on a man-made base, including a

graded earth mound, shall be meanized from the sv-

enge natural grade, where the sign is to be located,

Union Village PUD Stage 1 Special Districts 3 & 4 Standards

SPECIAL DISTRICTS 3 & 41 REGIONAL COMMERCIAL (CONT.)

trance from State Routes 63 and 741 and Greentwee Road.

 Entrance Monument Signs, An Entrance Monument Sign shall be freestanding with a maximum sign area of 30 square feet per side with a maximum of free sides. The sign shall be a maximum of free field high. The sign shall not include any changeable copy, shall not bear a commercial message and shall not be internally illuminance.

 Ensume Wall Signs. An Entrance Wall Sign shall be assoched to a wall. The maximum sign area is 30 square feet per side. The sign shall be a maximum of five feet high. The sign shall not include may changeable copy, shall not

bear a commercial memory and shall not be internally illuminated. The wall to which it

is mounted may be a maximum of 12 ft. high with picts of a maximum of 15 ft. high.

Wall, Projecting, Canopy, or Awaing Signs. Wall signs (mergal or stuched to a building), projecting, canopy, or swaning signs are permitted in accordance with the following:

- The maximum square feet of any combination of wall, projecting, cutopy, or swings up as on a single structure shall not exceed one square foot per lineal foot of building from gr. The allowable sign area may be allocated no more than one sign.
- The above ratio shall apply separately to each building from age that faces a public or private street.
- Allowable sign area may be allocated to a wall that is not building fromage, but the combined sign area shall not exceed the machinema square feet allowed.

 No changeable copy sign shall be permitted.
 No wall sign shall project more than 15 inches beyond any building facade, canopy facade, or

- wall. • Wall sogna shall be limited to individually
- mounted lotten or logos. Back-lit light box style signs that have interchangeable sign faces shall be prohibited.
- Awnings shall not be backlin. Asymings may incorporate signage but the total area of signage on an awning shall be conned as part of the motionum wall sign area permitted for the building.
- Signs located on catopies for the rale of antomotive field shall be considered catopy signs.
 Soch catopies shall be considered a separate structure for the purpose of determining allowable sign area. The maximum area of signs

on such surgements shall not exceed one-half

SPECIAL DISTRICTS 3 & 4; REGIONAL COMMERCIAL (CONL)

square foot per lineal foot of canopy building frontage. The allowable sign area may be allocated to more than one sign.

Multi-family, Missed-Use and Commercial Buildings shall have their signage integrated into the building emblature or entimate portico or a similar location otherwise incorponated into the architecture.

Signs for Civic Buildings at T3, T4 and within Parks and Greens thall be either Fore Standing or incorporated into the architectural design of the building. Signs for Civic Buildings at T5 shall be incorporated into the architectural design of the building.

Changeable Copy. Freestanding signs may include a changeable copy sign provided that it does not comprise more than 75% of the total sign area. The changeable copy shall not change more than one time per 60-second period. The changeable copy sign may be manually changed or may be an electronic massage sign but electronic measuring areas shall not comprise more than 25% of the total sign area. The changeable copy sign shall have an automatic dimming expanding that adjunts the brightness to the ambient highs as all times of day and angin.

Foul Price Displays. Digital fact price signs are permitted for automotive field sales. Such price signs shall be included in the allowable sign area for the use.

Monu Boards. Menu boards are permitted.

- Prohibited signs include the following:
- backlit signs
 - free-standing signs, except the cutrance signs
 Signs in the right-of way unless specifically permitted in this spice
 - Sign Excupt from these standards
 - · Pennants, banners (except Tamponey Signs).
 - streamens and similar type devices intraded to grab the attention of drivers or pedastrians
- · Roof sign, except neon signs on an open
- meal finnework
- Flags intended for advertising or commercial purposes
- Signs emitting sounds

 All portable adverting rigss (mobile signs on wheels, etc.) and signs mounted, stached, parated, etc. on trailers, boats or motor vehicles except those on hierard commercial delivery and service vehicles

- Beacom and searchlights, encept for enter-
- Seach berboses
- Off-premier signs
- Billboards
- Flashing, moving, blinking, racer type, inser-

SPECIAL DISTRICTS 3 & 4: REGIONAL COMMERCIAL (CONL)

mittent, rotating, moving or sevolving signs, whilligig devices, inflatable signs and rethered ballooss, ribbors, spinners, and other similar types of strention-getting devices

 Merchandisc, equipment, products, vehicles or other items not themselves for allo and placed for attention-getting, identification or adverting purposes

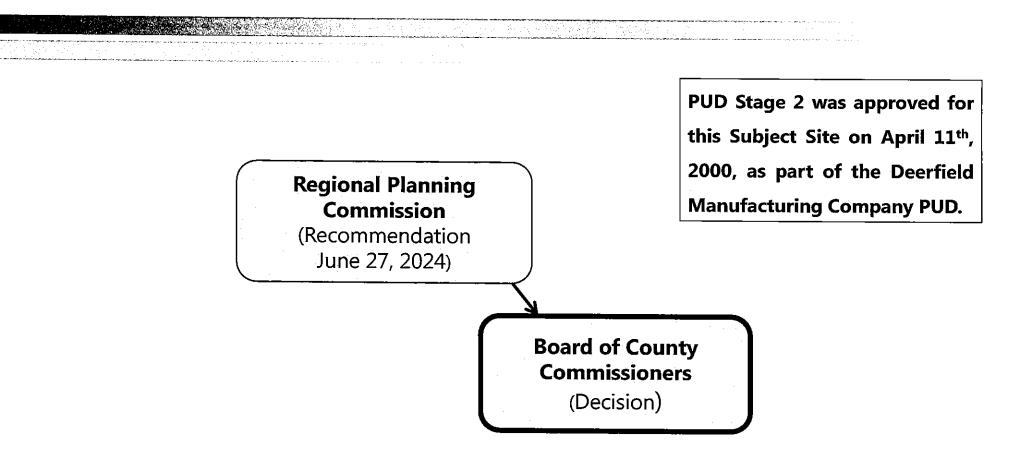
· Back-It light box style signs.



Southwest Golf Ranch Revised PUD Stage 2 Union Township

Prepared for the Board of County Commissioners Date: August 20, 2024

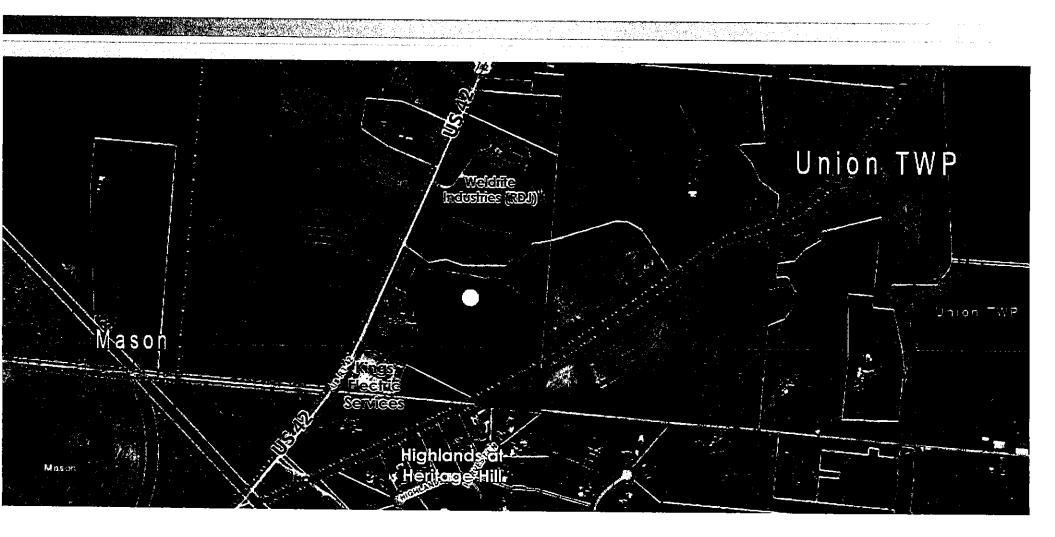
PUD Stage 2 Process




Project Overview

Property Owners	Chinar Property Group LLC and Scott & Jill Aston
Site Location	2880 S. Rt. 42, Lebanon, OH 45036
PUD Site Area	26.3222-Acres
Zoning	B-2 PUD Community Commercial Business
Current Use	Golf Driving Range & Miniature Golf
Wastewater	On-site

Vicinity Map





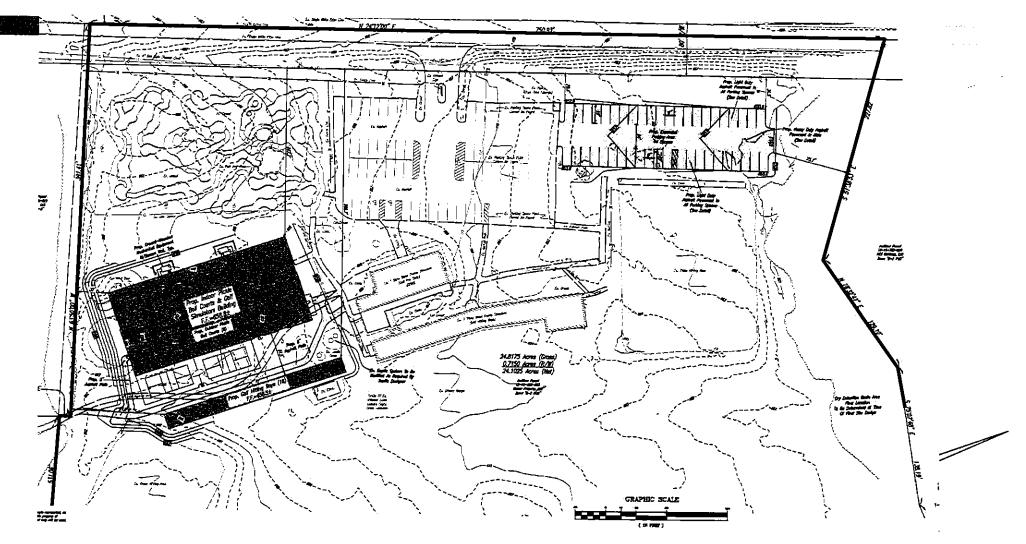
PUD Stage 2 Required

- Added New Use (Indoor Recreational Facility)
- Changes in the Site Plan
 - o Two new buildings

• Additional Parking (65 current spaces, with an additional 44 proposed spaces)

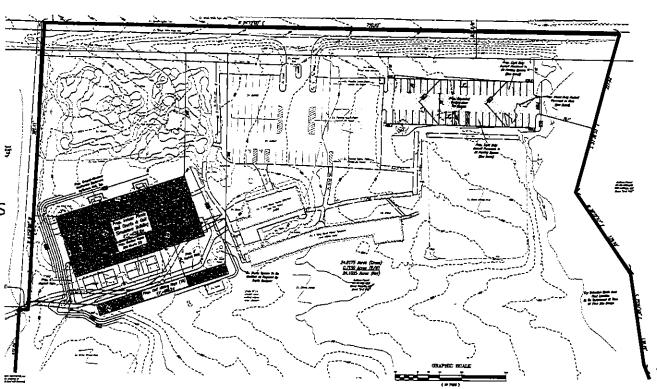
 Exceeding the previously established building height of 20 feet (Approved at PUD Stage 2 on April 11th, 2000, Resolution #00-634). <u>A 35 foot structure is proposed.</u>





Proposal

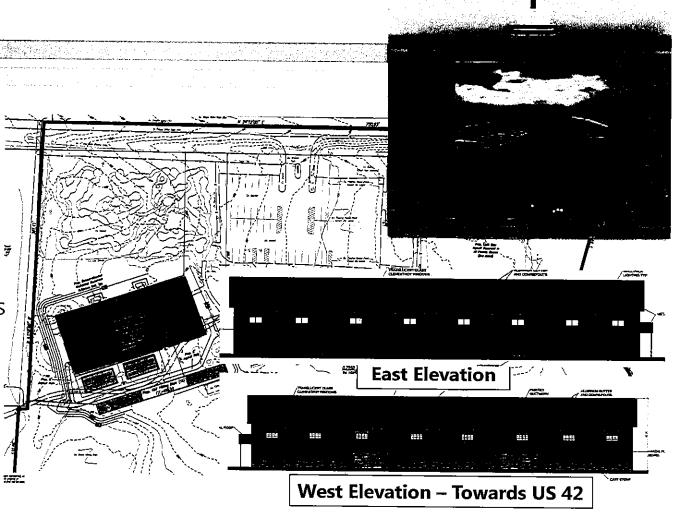
- 1. 15,940 S.F Indoor Recreational Facility
 - a. Six (6) Pickleball Courts [Indoor]
 - b. Two (2) Pickleball Courts [Outdoor]
 - c. Seven (7) Golf Simulators
- 2. Golf Driving Range Bays



Proposal

1. 15,940 S.F Indoor Recreational Facility

- a. Six (6) Pickleball Courts [Indoor]
- b. Two (2) Pickleball Courts [Outdoor]
- c. Seven (7) Golf Simulators
- 2. Golf Driving Range Bays



Proposal

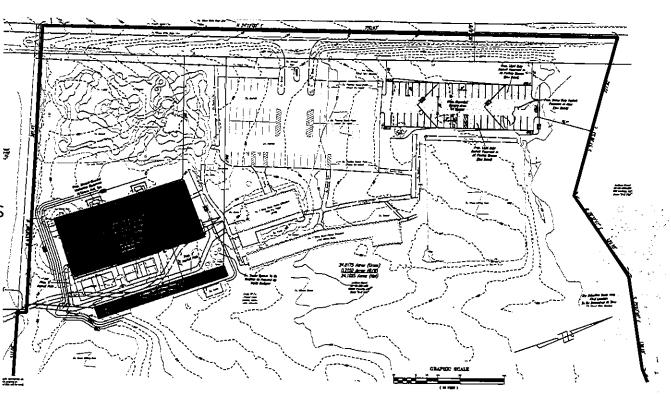
1. 15,940 S.F Indoor

Recreational Facility

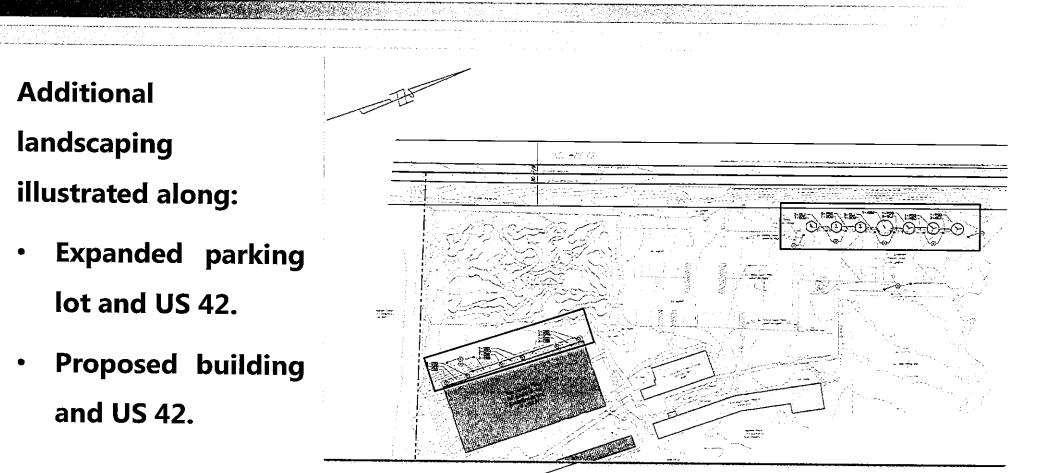
- a. Six (6) Pickleball Courts [Indoor]
- b. Two (2) Pickleball Courts [Outdoor]
- c. Seven (7) Golf

Simulators

2. Golf Driving Range Bays



Buffers

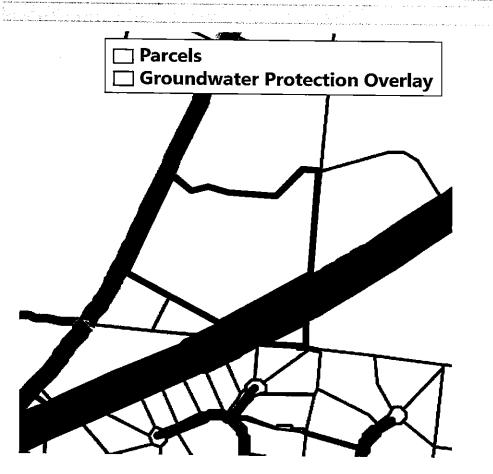







Environmental Features

. .





Staff Recommendation

Staff recommends **approval** of the **Southwest Golf Ranch PUD Stage 2** to the Warren County Board of Commissioners, subject to the following conditions:

- 1. All plans and proposals from the applicant shall be made conditions of approval unless modified by one of the following conditions.
- 2. Compliance with the Warren County Subdivision Regulations, the Warren County Zoning Code, the Warren County Thoroughfare Plan, and the PUD Stage 1 conditions of approval (Resolution# 99-2044).
- 3. Compliance with the Warren County Soil and Water Conservation District (SWCD) Erosion and Sediment Control Plan requirements. Prior to construction, an Earth Disturbing permit must be obtained from the Warren County Soil and Water Conservation District if more than an acre of disturbance is planned. The applicant shall work with the Warren County Floodplain Administrator regarding flood zones located on the property, and to determine if permitting is required.

Staff Recommendation

- 4. The applicant shall contact the Ohio Department of Transportation (ODOT) for review and to determine if a traffic impact analysis is necessary. If a traffic impact analysis is required, the analysis shall be conducted prior to approval of PUD Stage 3. The site's internal vehicular circulation shall be reviewed and approval by the Warren County Engineer's Office prior to the approval of PUD Stage 3.
- 5. Water facilities shall comply with the Warren County Water & Sewer Department standards, and any improvements deemed necessary by the Warren County Water & Sewer Department shall be installed by the developer.
- 6. On-site septic systems shall be reviewed and approved for each use by the Warren County Health Department / Ohio EPA. If it is determined that the subject site will generate more than 1,000 gallons of wastewater per day, the Ohio EPA will have jurisdiction to review the septic system.

Staff Recommendation

- 7. Buildings comply with the architectural designs approved by the Warren County Board of Commissioners.
- 8. Maximum building height shall be established at 35 feet.
- 9. Prior to PUD Stage 3, the applicant shall submit an updated Site Plan, in compliance with the WCRZC 1.303, identifying:
 - a. The entire PUD area (Parcels 12-15-300-023 & 12-15-300-022).
 - b. The approved parking dimensions, in compliance with the WCRZC 3.311 (C).
 - c. Building elevations and dimensions for the golf driving bay expansion.
 - d. Additional landscaping for the existing parking along Highway 42, in compliance with the WCRZC 3.403 (B).
 - e. Location and dimensions of all existing and proposed easements.
 - f. Location of the septic system(s) and leach fields for each use.
- 10. Review and approval from the Warren County Engineer's Office and Soil & Water Conservation District regarding the proposed stormwater management plan.

Backup Slides

Submitted Narrative Letter

Dear Members of the Warren County Board of Commissioners,

On behalf of the owers of the above property, Chinar Property Group, we are requesting the current PUD be modified to accommodate a new building to the property. The building will be approximately 15,940 square feet. The building will house golf simulators along with six pickle ball courts. In addition there will be built an open sided structure housing eighteen golf hitting bays that is like the current hitting bay building.

The B2-PUD element that needs to be modified for the building is it's height. The current clubhouse is 20' tall. We are requesting a modification to 35 feet which is the same height restriction as residential zoning and would allow for superior pickle ball play.


We were asked to provide information concerning the employees at the facility and what is expected after construction.

Season Employment

- 3 Full Time and 2 Part Time (Pro Shop, Lesson, POS)
- 1 Full-time Lawn Mowing, and 1 part-time.
- 1 full time Ball Picker
- Part Time Lawn Maintenance person (Contracted)

Off Season

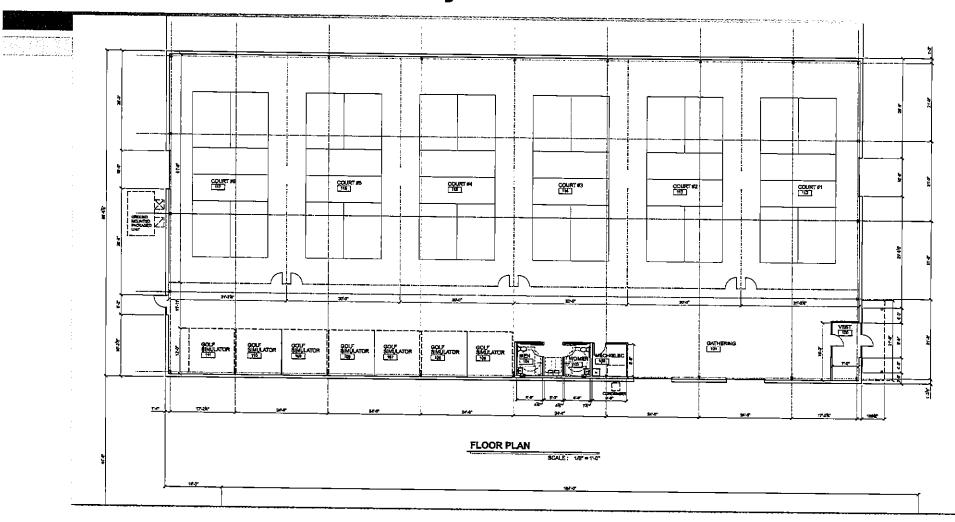
- 2 Full Time, 1 Part-Time (Pro Shop, Lesson, POS)
- 1 part-time Lawn Mowing, and 1 part-time Ball Picker



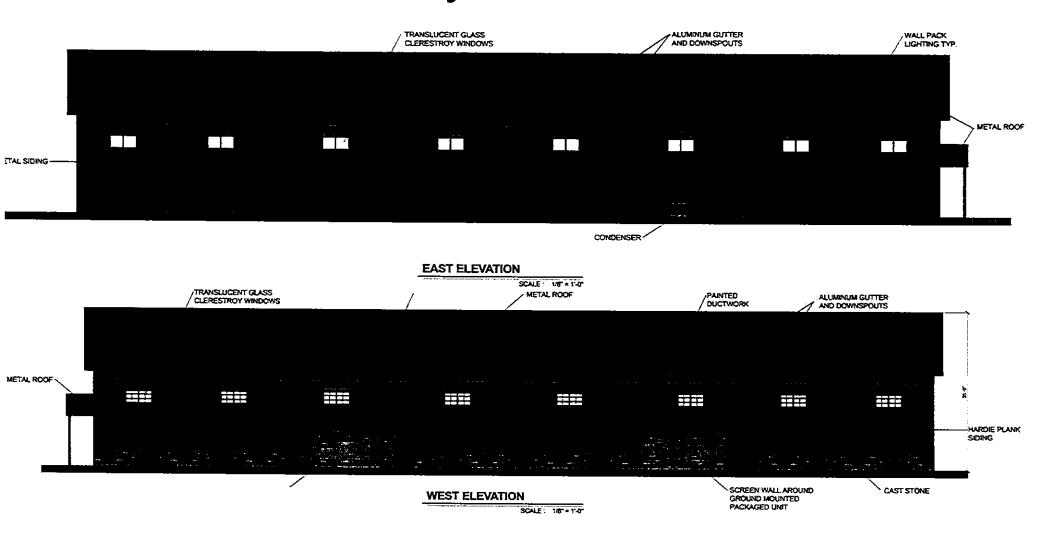
Submitted Narrative Letter – Page 2

After The New Building (due to the indoor facility, it will be all year-round) • 4 Full Time • 3 Part Time • 1 Full-time Lawn Moving, and 1 part-time. • 1 full time Ball Picker • 1 Part-time Ball Picker • Part-Time Lawn Maintenance person (Contracted) The hitting bay building has not been fully designed, below are a couple of pictures of the current building.

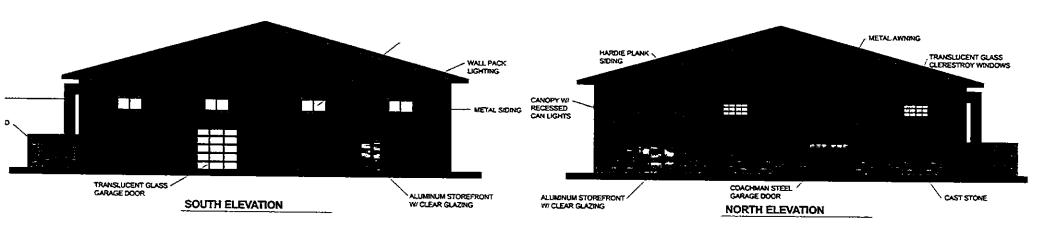
Indoor Recreational Facility – Floor Plan



Indoor Recreational Facility – Elevations



Indoor Recreational Facility – Elevations



PUD Stage 2 Approval (Resolution# 00-634)

JIOARD OF COUNTY COMM, ONERS WARREN COUNTY, OHIO			
Resolution	мария Дан _ Арс 11_11_ 2000	•	RESOLUTION 00-634 APRIL 11, 2000 PAGE 2
 APPROVE THE PRELIMINARY SITE PLAN FOR PROPERTY (aka Deorfield Manufacturing PUD) BE IT RESOLVED, to approve the preliminary site Property (aka Deorfield Manufacturing) in Union To conditions. Compliance with Warren County Commissioner Approval of the access driveway intersection loc of Transportation (ODOT), including any use 42, per the Requirements and Standards for th Roadway Feellities. Any additional right-of- improvements shall comply with the Warren C Regulations for the Desting of Starters. Approval of on-site vehicular circulation by the ' Township Fire Department. Approval of an environment of the Desting of Starters that any filled areas as to load bearing capacity for Staffing and leave as to load bearing capacity for Staffing areas as to load bearing capacity for Staffing Township Fire Destruct. Approval of environment control by the Warren Co Development In the 100 year flood plain shall any filled areas as to load bearing capacity for Staffingent Control Regulations, prior to begins 7. Approval of a densiled landscaping plan, includit to final site plan approval. Meture vegetation shall be maintained and reflected as such on the 	plan for the Kevia O'Sullivan wraship, subject to the following a Resolution 99-2044. atlon and design by the Ohio Department senary improvements along U.S. Route a Design and Construction of Stream and vay aceds in relation to sold Zeanty Official Thoroughfare Plan. Warren County Engineer and the Union ounty Engineer, per the Rules and nagement Systems. new Provention my Building Department. be subject to compaction testing of support of proposed structures. Warren County Soil with the Warren County Engine and ing any earch moving activities. In scoreing of the trash dumptar, prior along the outside boundaries of the size along the outside boundaries of the size		 Approval of a detailed signage plan, prior to fina faced, internally-illuminated, ground-mounted total height and 54 square feet per face, along front well sign, per the same size specification driving range variage distance signs as necess subject to Zoning Inspector approval. Sight-opproval of a detailed lighting plan, including plan approval. Illumination shall not pose a g 0.2 footneadles along outside boundaries of the The Warre County Commissioners reserve of lighting, as decated necessary. Submission of building elevation drawings for the approval. Development of the proposed ministure golf coudeties of the total height of the clubhouse. Future development of the 1.505 are remaind approval of a revised preliminary and final size counts commissioners. Future development of the 1.505 are remaind approval of a revised preliminary and final size counts commissioners. Outdoor golf activities shall be restricted to bet and 10:00 P.M. Mr. Crisenbery moved for adoption of the foregoing Mr. Kilburn - yea Mr. Crisenbery - yea Resolution adopted this 11th day of April, 2000
	APA 1.5 2000		BOAR JC Time E
			COL PRC

- l site plan approval. A single twinentry sign, not to exceed 12 feet in with one (1) single-sided clubhouse as, shall be permitted. Directional and mry without illumination, shall be fistance evaluation by ODOT so to
- hotometric analysis, prior to final site lare nuisance and shall not exceed he PUD zoned for residential uses. he right to further restrict exterior
- the clubhouse, prior to final site plan
- urse shall be subject to approval of of any structure or fixture shall not
- der to the southeast shall be subject to to plans by the Warren County on of the covered tees, miniature golf woval of a revised final site plan by
- ween daylight
- resolution, being seconded by te resulted:

D OF COUNTY COMMISSIONERS

.

1000

Joan Milanda

cc: RPC Plat File

PUD Stage 2 Approval (Resolution# 00-634)

	RESOLUTION 00-634 APRIL 11, 2000 PAGE 2	
	8. Approval of a detailed signage plan, prior to final site plan approval. A single twin- faced, internally-illuminated, ground-mounted entry sign, not to exceed 12 feet in total height and 54 square feet per face, along with one (1) single-sided techbiouse front wall sign, per the same size specifications, shall be permitted. Directional and driving range yardege distance signs as necessary, without limination, shall be subject to Zoning Inspector approval. Sight-distance evaluation by ODOT so to prevent any obstruction by the entry sign.	
· ·		Condition #11: Development
	9. Approval of a detailed lighting plan, including phonometric analysis, prior to final site plan approval. Illumination shall not pose a glare nuisance and shall not exceed 0.2 footcandics along outside boundaries of the FUD zoned for residential uses. The Warran County Commissioners reserve the right to further restrict exterior lighting, as deemed necessary.	the proposed miniature golf cou
	 Submission of building elevation drawings for the clubbouse, prior to final size plan approval. 	shall be subject to the approva
	 Development of the proposed ministere golf course shall be subject to approval of detailed architectural drawingz. Total height of any structure or fixture shall not exceed the total height of the clubhouse. 	detailed architectural drawir
	12. Future development of the 1.505 acre remainder to the southeast shall be subject to approval of a revised preliminary and final site plans by the Warren County Commissioners. The depicted fiture expansion of the covered test, miniature golf course and parking lot, shall be subject to approval of a revised final site plan by	Total height of any structure
	the Warren County Commissioners. 13. Outdoor golf activities shall be restricted to between daylight and 10:00 P.M.	fixture shall not exceed the to
	Mr. Crisenbery moved for adoption of the foregoing resolution, being seconded by Mr. Kilburn. Upon call of the roll, the following vote resulted:	height of the clubhouse
	Mrs. South - yea Mr. Kilburn - yea Mr. Crisenbery - yea	
	Resolution adopted this 11th day of April, 2000	
	BOARD OF COUNTY COMMISSIONERS	
	Tina Days, Clerk	
	ca: RPC Plat File	

nt of ourse al of ings. e or total

Revised PUD Stage 2 Approval (Resolution# 01-64)

BOARD OF COUNTY COMMA_JONERS WARREN COUNTY, OBIO Resolution <u>Notes 21-54</u> APPROVE A REVISED FINAL SITE PLAN FOR THE GOLF RANCH (DEERFUELD MANUFACTURING PUD) in UNION TOWNSHIP BE IT RESOLVED, to approve a revised final site plan for the Golf Ranch (Deerfield Manufacturing FUD) in Union Township, subject to the Golf Ranch (Deerfield Manufacturing FUD) in Union Township, subject to the Golf Ranch (Deerfield Manufacturing FUD) in Union Township, subject to the Golf Ranch (Deerfield Manufacturing FUD) in Union Township, subject to the Golf Ranch (Deerfield Manufacturing FUD) in Union Township, subject to the Golf Ranch (Deerfield Manufacturing FUD) in Union Township, subject to the Golf Ranch (Deerfield Manufacturing FUD) in Union Township, subject to the Golf Ranch (Deerfield Manufacturing FUD) in Union Township, subject to the Golf Ranch (Deerfield Manufacturing FUD) in Union Township, subject to the Golf Ranch (Deerfield Manufacturing FUD) in Union Township, subject to the Golf Ranch (Deerfield Manufacturing FUD) in Union Township, subject to the Golf Ranch (Deerfield Manufacturing FUD) in Union Township, subject to the Golf Ranch (Deerfield Manufacturing FUD) in Union Township, subject to the Golf Ranch (Deerfield Manufacturing FUD) in Union Township, subject to the Golf Ranch (Deerfield Manufacturing FUD) in Union Township, subject to the Golf Ranch (Deerfield Manufacturing FUD) in Union Township, subject to the Golf Ranch (Deerfield Manufacturing FUD) in Union Township, subject to the Golf Ranch (Deerfield Manufacturing FUD) in Union Township, subject to the Golf Ranch (Deerfield Manufacturing FUD) in Union Township, subject to the Golf Ranch (Deerfield Manufacturing FUD) in Union Township, subject to the Golf Ranch (Deerfield Manufacturing FUD) in Union Township, subject to the Golf Ranch (Deerfield Manufacturing FUD) in Union Township, subject (Deerfield Ranch (Deerfield R
 The requested split rail fence shall be located outside the U.S. Route public right-of-way and shall not continue an obstruction to sight distance or stormwater flow. Mr. Crisenbery moved for adoption of the foregoing resolution, being seconded by Mr. Kilburn. Upon call of the roll, the following vote resulted: Mra. South - yea. Mr. Kilburn - yea Mr. Crisenbery - yea Resolution adopted this 11th day of January, 2001. BOARD OF COUNTY COMMISSIONERS J. J. J
cc: RPC Zoning (file) Kevin O'Sullivan



Telephone (513) 695-1250 Facsimile (513) 695-2054

BOARD OF COUNTY COMMISSIONERS WARREN COUNTY, OHIO

406 Justice Drive, Lebanon, Ohio 45036 www.co.warren.oh.us commissioners@co.warren.oh.us

> *TOM GROSSMANN SHANNON JONES DAVID G. YOUNG*

BOARD OF COUNTY COMMISSIONERS WARREN COUNTY, OHIO

MINUTES: Regular Session - August 27, 2024

This is a summary of actions and discussions of the meeting. You may view this meeting through our YouTube Channel at <u>https://www.youtube.com/channel/UC1ELh0jGpXd4VV2DTgsuqPA</u> or by contacting our office.

The Board met in regular session pursuant to adjournment of the August 20, 2024, meeting.

David G. Young – present

Shannon Jones – present

Tom Grossmann – present

Krystal Powell, Clerk - present

- 24-1106 A resolution was adopted hiring Shelia Speaks as Protective Services Caseworker II within the Warren County Department of Job and Family Services, Children Services Division. Vote: Unanimous
- 24-1107 A resolution was adopted hiring Hannah Patton as Assessment Investigator Caseworker I within the Warren County Department of Job and Family Services, Children Services Division. Vote: Unanimous
- 24-1108 A resolution was adopted hiring Matthew Mumma as an EMA Specialist within Warren County Emergency Services Department. Vote: Unanimous
- 24-1109 A resolution was adopted approving the end of 365-day probationary period and pay increase for Heather Glardon within the Warren County Department of Job and Family Services, Human Services Division. Vote: Unanimous
- 24-1110 A resolution was adopted approving the end of 365-day probationary period and pay increase for Jordan Snyder within Warren County Telecommunications. Vote: Unanimous
- 24-1111 A resolution was adopted approving the reclassification of Sarah Roberts from Customer Advocate I to Customer Advocate II within OhioMeansJobs Warren County. Vote: Unanimous

24-1112 A resolution was adopted approving the promotion of Sarah Smith to Eligibility Referral Specialist III within the Warren County Department of Job and Family Services, Human Services Division. Vote: Unanimous

- 24-1113 A resolution was adopted approving the promotion of Anna White to QA Reviewer within the Warren County Department of Job and Family Services, Human Services Division. Vote: Unanimous
- 24-1114 A resolution was adopted approving the promotion of Alexander Stern to Eligibility Referral Specialist III within the Warren County Department of Job and Family Services, Human Services Division. Vote: Unanimous
- 24-1115 A resolution was adopted approving the promotion of Courtney Wilson to Eligibility Referral Supervisor within the Warren County Department of Job and Family Services, Human Services Division. Vote: Unanimous
- 24-1116 A resolution was adopted approving notice of intent to award bid to W.E. Smith Construction for the 2024 Hamilton Road Drilled Pier Wall Project. Vote: Unanimous
- 24-1117 A resolution was adopted awarding the bid to Cronin Ford North of Middletown for the purchase of Two (2) Ford F550 4x4 Super Duty Trucks for the Engineer's Office. Vote: Unanimous
- 24-1118 A resolution was adopted advertising for bids for the purchase of Two (2) Handicap Upfit 2024 Chrysler Voyager LX Vans and Two (2) Standard 2024 Chrysler Voyager LX Vans for Warren County Transit Service. Vote: Unanimous
- 24-1119 A resolution was adopted authorizing the President of the Board to sign a Subgrant Award Agreement on behalf of the Warren County Drug Task Force. Vote: Unanimous
- 24-1120 A resolution was adopted approving Change Order #1 with Ford Development Corporation for the Roachester Cozaddale Road Bridge #52-4.02 Rehabilitation Project. Vote: Unanimous
- A resolution was adopted authorizing acceptance of quote from W.C. Storey & Son, Inc. to provide a 2,000 Gallon Double Wall Tank for Diesel Fuel and a 1,000 Gallon Double Wall Tank for Unleaded Gasoline, including associated equipment on behalf of the Engineer's Office. Vote: Unanimous
- 24-1122 A resolution was adopted entering into Classroom Training Agreement on behalf of OhioMeansJobs Warren County. Vote: Unanimous
- 24-1123 A resolution was adopted authorizing acceptance quote from Buckeye Power Sales Co. Inc. for Renewal of preventative maintenance agreement on behalf of Warren County Telecommunications. Vote: Unanimous

- 24-1124 A resolution was adopted approving Change Order No. 7 to the contract with Building Crafts Inc. for the RAR Water Treatment Plant Membrane Softening Upgrades Project. Vote: Unanimous
- 24-1125 A resolution was adopted acknowledging payment of bills. Vote: Unanimous
- 24-1126 A resolution was adopted entering into a Subdivision Public Improvement Performance and Maintenance Security Agreement with Entech Greentree, LLC for the installation of certain improvements in Greentree Meadows, Section 1, situated in Turtlecreek Township. Vote: Unanimous
- 24-1127 A resolution was adopted entering into a street and appurtenances (including sidewalks) security agreement with Entech Greentree, LLC for installation of certain improvements in Greentree Meadows, Section 1 situated in Turtlecreek Township. Vote: Unanimous
- 24-1128 A resolution was adopted approving various record plats. Vote: Unanimous
- 24-1129 A resolution was adopted approving a supplemental appropriation into Commissioners Fund #11011111. Vote: Unanimous
- 24-1130 A resolution was adopted approving an appropriation adjustment within Telecommunications Department Fund #4492. Vote: Unanimous
- 24-1131 A resolution was adopted approving an appropriation adjustment within the Water Revenue Fund #5510. Vote: Unanimous
- 24-1132 A resolution was adopted approving an appropriation adjustment within the Sewer Revenue Fund #5580. Vote: Unanimous
- 24-1133 A resolution was adopted approving requisitions and authorizing the County Administrator to sign documents relative thereto. Vote: Unanimous
- 24-1134 A resolution was adopted approving a supplemental appropriation into Commissioners Fund #11011110 and an operational transfer from General Fund #11011110 into Health Benefits Fund #6632. Vote: Unanimous
- 24-1135 A resolution was adopted approving the RDJ PUD Stage 2 in Turtlecreek Township subject to conditions. Vote: Unanimous

DISCUSSIONS

On motion, upon unanimous call of the roll, the Board accepted and approved the consent agenda.

ADMINISTRATIVE HEARING

RDJ PUD STAGE 2 IN UNION TOWNSHIP

The Board met this 27th day of August 2024, in the Commissioners' Meeting Room, for the administrative hearing to consider the application for the RDJ PUD Stage 2 in Union Township.

Commissioner Young opened the hearing and requested Krystal Powell, Clerk of Commissioners, identify for the record when the site was posted with signage stating the site would be subject to a public process, how and when the written notice of this hearing was sent to the Applicant and all owners of property within 500 feet from the parcel lines of the site subject, and how and when the administrative hearing was advertised.

Commissioner Young then proceeded to administer the oath to anyone desiring to give testimony during this administrative hearing.

Cameron Goschinski, Regional Planning Commission, presented the attached PowerPoint presentation outlining the property address, parcel size, and current zoning. Mr. Goschinski further stated the applicant is proposing the construction of a 12,000 square foot metal fabrication/ welding shop, a 3,000 square foot pole building, a 7,150 square foot banquet facility, a 5,200 square foot agricultural equipment storage facility, a 2,400 square foot livestock building, and a proposed residence.

Rex Jaeger, applicant and property owner, stated his plans for the PUD Stage 2 are similar to those of Stage 1 with the exception of cutting out the residential property and slightly moving the location of the proposed agriculture storage building.

Upon further discussion, the Board resolved (Resolution #24-1135) approving the RDJ PUD Stage 2 in Turtlecreek Township subject to conditions.

Upon motion the meeting was adjourned.

David G. Young, President

Tom Grossmann

Shannon Jones

I hereby certify that the foregoing is a true and correct copy of the minutes of the meeting of the Board of County Commissioners held on August 27, 2024, in compliance with Section 121.22 O.R.C.

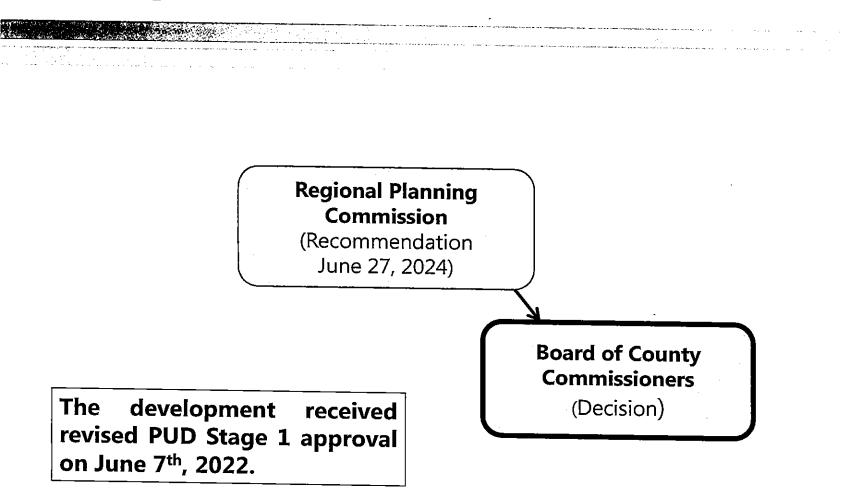
Krystal Powell, Clerk Board of County Commissioners Warren County, Ohio



RDJ Community PUD Stage 2 Union Township

Prepared for the Board of County Commissioners Date: August 27, 2024

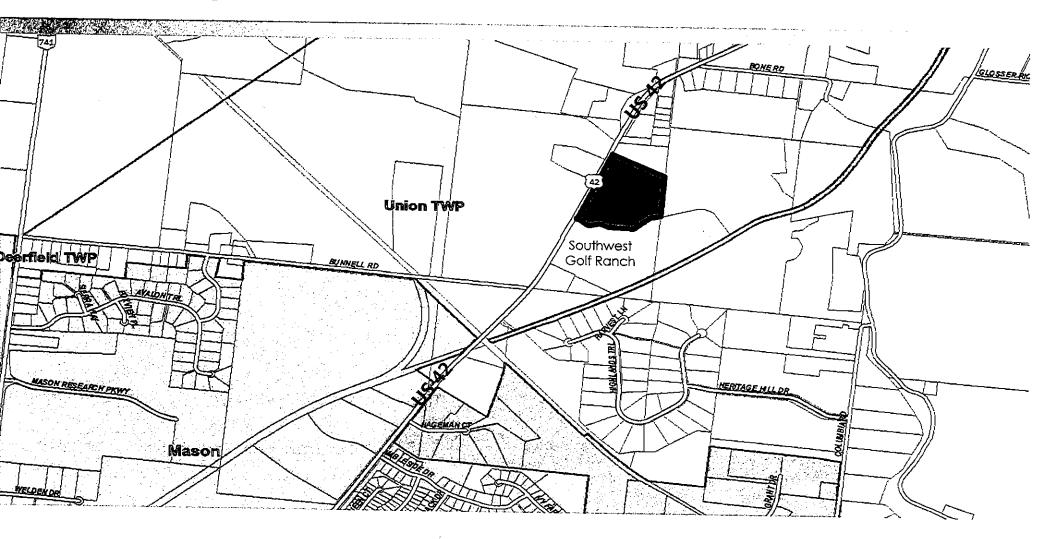
PUD Stage 2 Process




Project Overview

Property Owner	RDJ Holdings LLC
Site Location	2752 S. US 42, Lebanon, OH 45306
Site Area	19.971 Acres
Zoning	B-2 PUD Community Commercial Business
Current Use	Metal Fabrication / Welding Shop
Wastewater	On-site

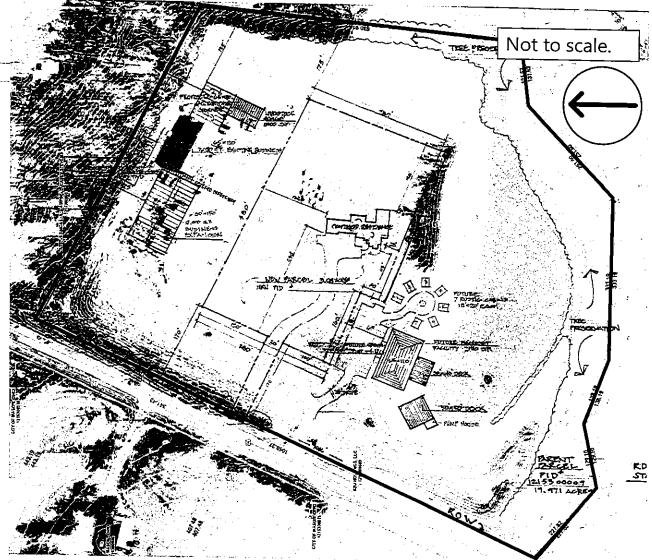
Vicinity Map



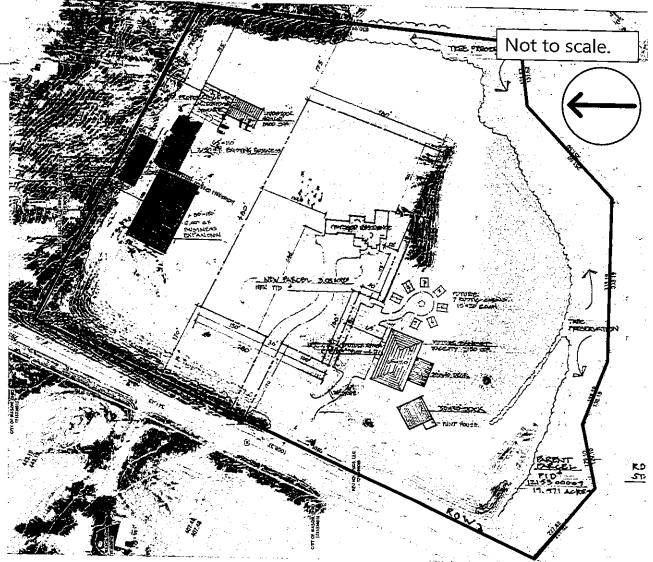
Aerial



- 1. Metal Fabrication / Welding Shop
 - a. 12,000 S.F Business Expansion
 - b. 3,000 S.F Pole Building
- 2. Wedding / Event Center
 - a. 7,150 S.F Banquet Facility
 - b. 1,200 S.F Deck
 - c. 2,500 S.F Dock (w/ attached Pump House)
 - d. Seven (7) 300 S.F. Rustic Cabins
- 3. Agricultural Storage Facility
 - a. 5,200 S.F. Agricultural Equipment Storage
 - b. 2,400 Livestock Building
- 4. Proposed Residence



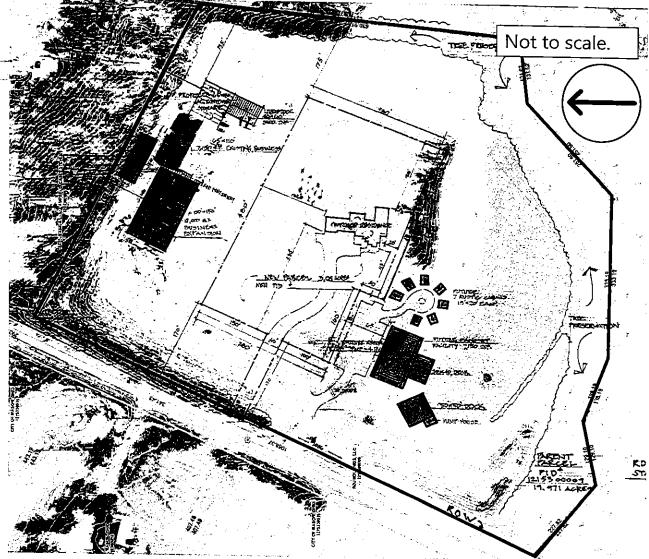
- 1. Metal Fabrication / Welding Shop
 - a. 12,000 S.F Business Expansion
 - b. 3,000 S.F Pole Building
- 2. Wedding / Event Center
 - a. 7,150 S.F Banquet Facility
 - b. 1,200 S.F Deck
 - c. 2,500 S.F Dock (w/ attached Pump House)
 - d. Seven (7) 300 S.F. Rustic Cabins
- 3. Agricultural Storage Facility
 - a. 5,200 S.F. Agricultural Equipment Storage
 - b. 2,400 Livestock Building
- 4. Proposed Residence



- 1. Metal Fabrication / Welding Shop
 - a. 12,000 S.F Business Expansion
 - b. 3,000 S.F Pole Building

2. Wedding / Event Center

- a. 7,150 S.F Banquet Facility
- b. 1,200 S.F Deck
- c. 2,500 S.F Dock (w/ attached Pump House)
- d. Seven (7) 300 S.F. Rustic Cabins
- 3. Agricultural Storage Facility
 - a. 5,200 S.F. Agricultural Equipment Storage
 - b. 2,400 Livestock Building
- 4. Proposed Residence



stant plantantes

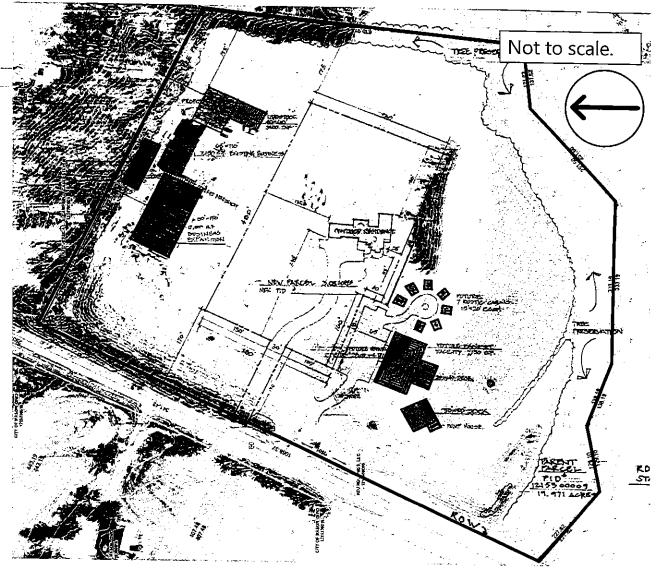
- 1. Metal Fabrication / Welding Shop
 - a. 12,000 S.F Business Expansion
 - b. 3,000 S.F Pole Building

2. Wedding / Event Center

- a. 7,150 S.F Banquet Facility
- b. 1,200 S.F Deck
- c. 2,500 S.F Dock (w/ attached Pump House)
- d. Seven (7) 300 S.F. Rustic Cabins

3. Agricultural Storage Facility

- a. 5,200 S.F. Agricultural Equipment Storage
- b. 2,400 Livestock Building
- 4. Proposed Residence



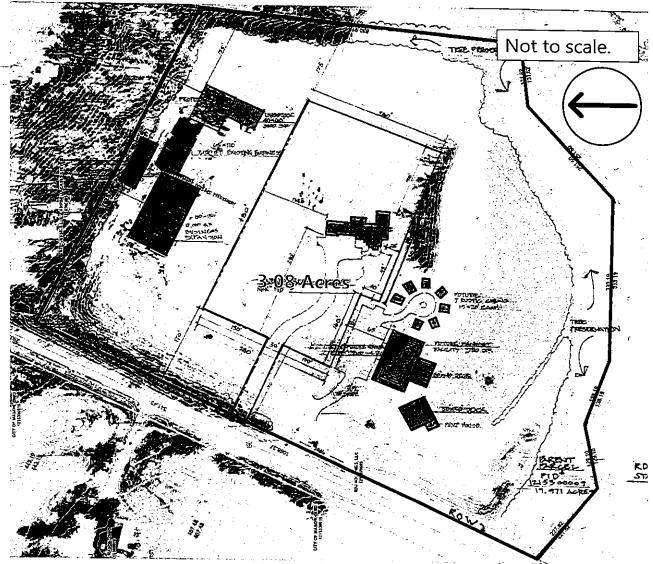
- 1. Metal Fabrication / Welding Shop
 - a. 12,000 S.F Business Expansion
 - b. 3,000 S.F Pole Building

2. Wedding / Event Center

- a. 7,150 S.F Banquet Facility
- b. 1,200 S.F Deck
- c. 2,500 S.F Dock (w/ attached Pump House)
- d. Seven (7) 300 S.F. Rustic Cabins

3. Agricultural Storage Facility

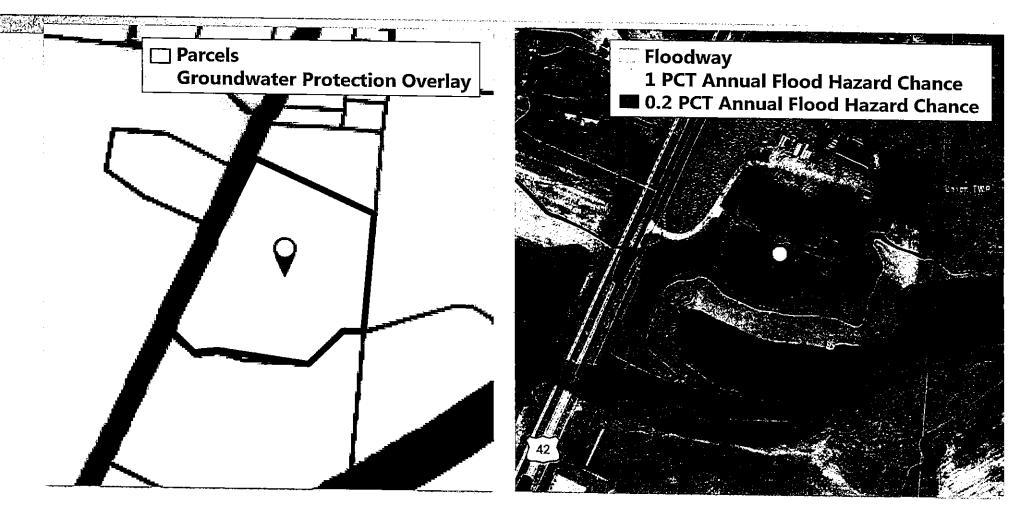
- a. 5,200 S.F. Agricultural Equipment Storage
- b. 2,400 Livestock Building
- 4. Proposed Residence



Zoning – B-2 PUD



Environmental Features



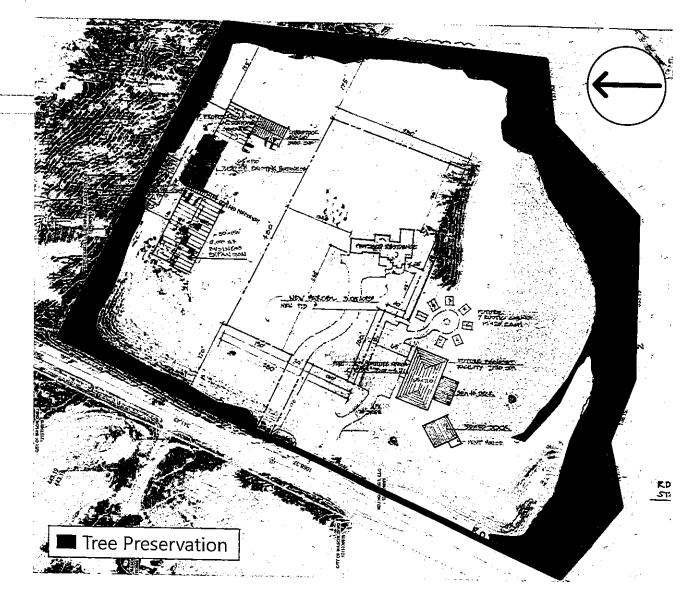
Buffers

A COMPANY AND SECTION

Tree preservation

 along the subject site
 boundaries identified
 on Site Plan

 No additional buffers or landscaping are proposed



and the second sec

Staff recommends <u>approval</u> of the **RDJ Community PUD Stage 2** to the Warren County Board of Commissioners, subject to the following conditions:

- 1. All plans and proposals from the applicant shall be made conditions of approval unless modified by one of the following conditions.
- 2. Compliance with the Warren County Subdivision Regulations, the Warren County Zoning Code, the Warren County Thoroughfare Plan, and the PUD Stage 1 conditions of approval (Resolution# 22-0843).
- 3. Compliance with the Warren County Soil and Water Conservation District (SWCD) Erosion and Sediment Control Plan requirements. Prior to construction, an Earth Disturbing permit must be obtained from the Warren County Soil and Water Conservation District if more than an acre of disturbance is planned. The applicant shall work with the Warren County Floodplain Administrator regarding flood zones located on the property, and to determine if permitting is required.

and the second second

4. Prior to PUD Stage 3, the applicant shall work with the Warren County Soil and Water Conservation District, concerning the location of rustic cabins located within the flood fringe. All structures located within the flood fringe shall receive the Warren County Soil & Water Conservation District Administrator's (Warren County Floodplain Administrator) approval.

5. That Resolution # 22-0843, Condition #9, is interpreted to mean any of the following:

- a. Prior to PUD Stage 3, the applicant shall submit a revised site plan illustrating the cabins located outside of the floodplain; or
- b. Prior to PUD Stage 3, the applicant shall submit a revised site plan illustrating the cabins elevated above the base flood elevation.
- 6. Prior to PUD Stage 3 approval for non-residential uses, the applicant submits a stormwater management plan approved by the Warren County Engineer's Office.

7. The applicant shall contact the Ohio Department of Transportation (ODOT) for review and to determine if a traffic impact analysis is necessary. If a traffic impact analysis is required, the analysis shall be conducted prior to approval of PUD Stage 3. The site's internal vehicular circulation shall be reviewed and approved by the Warren County Engineer's Office prior to the approval of PUD Stage 3.

المراجع والمراجع والمراجع والمراجع والمراجع والمراجع والمراجع المراجع والمراجع والمراجع والمراجع والمراجع والم

and the second se

- 8. At Alternative Plat review, the applicant shall dedicate the required right-of-way, in accordance with the Warren County Thoroughfare Plan.
- 9. Water facilities shall comply with the Warren County Water & Sewer Department standards, and any improvements deemed necessary by the Warren County Water & Sewer Department shall be installed by the developer.

10. On-site septic systems shall be reviewed and approved for each use by the Warren County Health Department / Ohio EPA. If it is determined that the venue will generate more than 1,000 gallons of wastewater per day, the Ohio EPA will have jurisdiction to review the septic system. The developer shall comply with the Warren County Health Department regulations and standards regarding on-site septic systems and comply with the minimum setback distances for septic systems from detention basins.

- 11. All welding shall be performed and conducted inside of the building. All materials and storage pertaining to the welding shop use shall be kept inside a building or screened from view of persons on contiguous property or persons using public right-of-way.
- 12. The addition of agricultural structures and uses to the subject site constitutes a revised Site Plan review.

the second s

13. Prior to PUD Stage 3, the applicant shall submit an updated Site Plan, in compliance with the WCRZC 1.303, identifying:

- a. Building height;
- b. Building elevations for the business expansion, proposed residence, future banquet facility, and cabins;
- c. Parking location and dimensions of each parking space, and ensure that the site plan illustrates the required number of parking spaces for each use as determined in the WCRZC Table 3.307-1;
- d. Location and dimensions of all existing and proposed easements;
- e. Proposed landscaping and location (as applicable);
- f. Location of the septic system(s), and leach fields;
- g. The typical cross-section for the private driveway, and width of drive lanes; and
- h. A driveway apron located along State Route 42, in accordance with the Warren County Rural Zoning Code, Figure 3.311-2.

and the second second

Backup Slides

PUD Stage 1 – Resolution #22-0843

- 1. All plans and proposals of the applicant shall be made conditions of approval, unless modified by one of the following conditions.
- 2. Compliance with the Warren County Rural Zoning Code which is in effect at the time of issuance of any Zoning Permit so long as the underlining district provisions do not conflict with the intent of the PUD, the Warren County Subdivision Regulations, and the PUD Stage 1 approval conditions as approved by the Board of County Commissioners.
- 3. Compliance with the standards for Wedding and Event standards outlined in section: 3.206.17 of the Warren County Rural Zoning Code. The Wedding and Event Facility is allowed as a permitted use subject to site plan review by the Board of County Commissioners.
- 4. Compliance with the standards of B1 zoning of section 2.205 of the Warren County Rural Zoning Code.
- 5. Prior to PUD Stage 3 approval for non-residential uses, the applicant submits a stormwater management plan approved by the Warren County Engineer's Office.

1	ALLED DF CHART COLDUFURNER ALLED COLNTT, DIHO
1	Resolution
1220	THE ANALY IN AN ADVIS ALL AND A THE
	الالكانكية, تدوية المعن اعمد العام "الأمور مع أراعة 2012 (arc the police handing to manufactor marking explosition of 1200 (facility and LLCcome of cleared Classe Classe Classes) (facility of the facility and handlows Classes) (facility and the facility of the facility and the facility of the faci
1	المستقبل ال المستقبل المستقبل المستقبل المستقبل المستقبل المستقبل المستقبل المستقبل المستقبل والمستقبل المستقبل المستقبل ال المستقبل المستقبل الم
	ությունը որոշությունը որոշ որոշ որոշ որոշ համարդությունը համարդությունը որոշ որոշ որոշ որոշ որոշ որոշ որոշ որո
	 All photo and properties of the application shall be standar considered af approval, acting workflyed by one of the Ballynderg servicings. Completions with the Warmer Course from 3 descent for which it is splitter at the standard instance of the Warmer Course from the standard that actions are service at the standard service of the standa
	⁴ Complete Wittens County Anna Product Strategy (Statistical System) (Statistical System) (Statistical Strategy (Statisticae Strategy (Statisticae Strategy (Statisticae Strategy (Statisticae St
ľ	inanaganya fara ayanna iyo ka Wayna Grado Ingina (Antas, 4, "The Baylant's Office dual depays for the With tagent and you have prior to PUD Stage magneticant (This If a tail for by an apply the inception, a shall be also prior to PUD Stage
ļ	 Print to PCD 2042-12 approach low-sector sector set on spin sector set of the sector set
 	ULDOLU73204 M2-594.01 UND 7, 302 NLD Devices price manks, impair hyperations for any lines makened a serviced data plane Devices price manks, impair hyperations and any 2023 det (plane).
	 Prior in PLD page 2 approach has the applicant submats a series of the plan Desired and address busined layout (out off to) the plandying.
:	
	• Private PRED mage 2 approach he for eaching, the opplease network a worked she plane Bastwise characterize beyond (or or plane) to bastwise. An one should be applied of the foregament methods being searched by Mr. Yange Upware 20 20 Georeticano - you de Samer - you characterize and the Samer - you maticion université of private 2007.
	• Professor PRED range 2 septements for the status, the opplease network a worked stop for Boundary data status, branch (or whyth) to justification. If the outbound of the status of the status of the status of the status of the outbound of the status of the status of the status of the status of the outbound of the status of the statu
2	*. Prior de PEED regis 2 septement de Dir sahin, the applicant nature a servical de plan Directory character interference (en applicable blanchiche). (et al. 2004) Les distants (et al. Perspasses restitutes blanchiche). (f. Generationes-sense (et al. 2004)) (n. 2004). (et al. 2004) (n. 2004). (et al. 2004). (n. 2004). (et al. 2004). (n. 2004). (et al. 2004). (et al. 2004). (et al. 2004). (et al. 2004). (et al. 2004).
2	• Professor PRD Tage 2 approach to Dir schlar, the opplicate noise is a worked size plan Basebourg data while beams for an dirac solution. • Professor the formation of the provided of the data of the
2	* Prior de PED rege 2 apprend he filor salar, die oppleen namme a workel die plan Beweinerschafte beziehn beweiner (est anderschafte beziehn) die Jest von ander 2 aller aller die forgenete mehrine being samme die beiter anderschaft die plan filor weiner beiter aller die forgenete mehrine being samme die beiter anderschaft die plan die Jest die beforden die forgenete mehrine being samme die beiter anderschaft die plan die Jest die beforden die forgenete mehrine being samme die beiter anderschaft die plan die Jest die beiter aller aller die Jest die beiter aller aller die Jest die beiter aller aller aller aller aller aller aller aller aller die Jest die beiter aller aller aller aller aller aller aller aller aller die Jest die beiter aller aller aller aller aller aller aller aller aller die Jest die beiter aller aller aller aller aller aller aller aller aller die Jest die beiter aller aller aller aller aller aller aller aller aller die Jest die beiter aller aller die Jest die Jest die beiter aller aller aller aller aller aller aller aller aller aller die Jest die beiter aller aller die die die die die die die die die die
2	* Prior de PED rege 2 apprend he filor salar, die oppleen namme a workel die plan Beweinerschafte beziehn beweiner (est anderschafte beziehn) die Jest von ander 2 aller aller die forgenete mehrine being samme die beiter anderschaft die plan filor weiner beiter aller die forgenete mehrine being samme die beiter anderschaft die plan die Jest die beforden die forgenete mehrine being samme die beiter anderschaft die plan die Jest die beforden die forgenete mehrine being samme die beiter anderschaft die plan die Jest die beiter aller aller die Jest die beiter aller aller die Jest die beiter aller aller aller aller aller aller aller aller aller die Jest die beiter aller aller aller aller aller aller aller aller aller die Jest die beiter aller aller aller aller aller aller aller aller aller die Jest die beiter aller aller aller aller aller aller aller aller aller die Jest die beiter aller aller aller aller aller aller aller aller aller die Jest die beiter aller aller die Jest die Jest die beiter aller aller aller aller aller aller aller aller aller aller die Jest die beiter aller aller die die die die die die die die die die
2	* Prior de PED rege 2 apprend he filor salar, die oppleen namme a workel die plan Beweinerschafte beziehn beweiner (est anderschafte beziehn) die Jest von ander 2 aller aller die forgenete mehrine being samme die beiter anderschaft die plan filor weiner beiter aller die forgenete mehrine being samme die beiter anderschaft die plan die Jest die beforden die forgenete mehrine being samme die beiter anderschaft die plan die Jest die beforden die forgenete mehrine being samme die beiter anderschaft die plan die Jest die beiter aller aller die Jest die beiter aller aller die Jest die beiter aller aller aller aller aller aller aller aller aller die Jest die beiter aller aller aller aller aller aller aller aller aller die Jest die beiter aller aller aller aller aller aller aller aller aller die Jest die beiter aller aller aller aller aller aller aller aller aller die Jest die beiter aller aller aller aller aller aller aller aller aller die Jest die beiter aller aller die Jest die Jest die beiter aller aller aller aller aller aller aller aller aller aller die Jest die beiter aller aller die die die die die die die die die die
2	* Prior de PED rege 2 apprend he filor salar, die oppleen namme a workel die plan Beweinerschafte beziehn beweiner (est anderschafte beziehn) die Jest von ander 2 aller aller die forgenete mehrine being samme die beiter anderschaft die plan filor weiner beiter aller die forgenete mehrine being samme die beiter anderschaft die plan die Jest die beforden die forgenete mehrine being samme die beiter anderschaft die plan die Jest die beforden die forgenete mehrine being samme die beiter anderschaft die plan die Jest die beiter aller aller die Jest die beiter aller aller die Jest die beiter aller aller aller aller aller aller aller aller aller die Jest die beiter aller aller aller aller aller aller aller aller aller die Jest die beiter aller aller aller aller aller aller aller aller aller die Jest die beiter aller aller aller aller aller aller aller aller aller die Jest die beiter aller aller aller aller aller aller aller aller aller die Jest die beiter aller aller die Jest die Jest die beiter aller aller aller aller aller aller aller aller aller aller die Jest die beiter aller aller die die die die die die die die die die

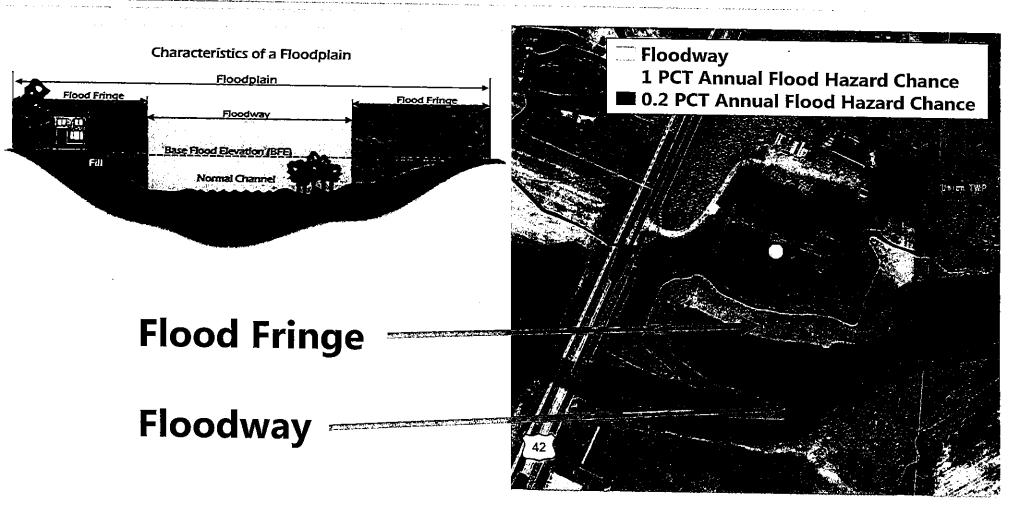
PUD Stage 1 – Resolution #22-0843

- 6. The Engineer's Office shall determine if a traffic impact analysis is necessary and what uses necessitates a TIS. If a traffic impact analysis is required, it shall be done prior to PUD Stage 3.
- 7. Prior to PUD Stage 2 approval for non-residential uses, the applicant submits a detailed site plan showing the amount of parking, lighting, signage and landscaping.
- 8. One (1) Single-Family Dwelling may be developed. The single-family use shall be developed in compliance with the development standards stated in the Warren County Rural Zoning Code R-1 Zoning.
- 9. Prior to PUD Stage 2 approval for the cabins, the applicant submits a revised site plan illustrating the cabins located beyond (not within) the floodplain.


!!	ガルムリア のデビロシルファ くりおしかったらの 火田二 ギメニョンパン くひというアナ、ひししつ	·
li		
.	Resolution	-,
i	any row relation of the row of row indication is a contract of the row of row o	
	 WHITEALCH, the flow of part of the Warni Count of a mail Count of WARD (WARD) and the Warni Count of a mail Count of WARD) and WARD (WARD) and WARD (WARD) and WARD (WARD) and WARD) and WARD (WARD) and WARD (WARD) and WARD) and WARD) and WARD (WARD) and WARD) and WARD) and WARD) and WARD (WARD) and WARD) and WARD)	; ; ;
	ELECLIFICATION (COMPC ANK), STREE "NAME" "Berning and a based for the axis, do any line which is a united at prim the strength of the foregrammed and the strength of the strength of the strength of the strength of the state and a based foregrammed and strength of the st	· · · · · · · · · · · · · · · · · · ·

Floodplain Characteristics

The second s

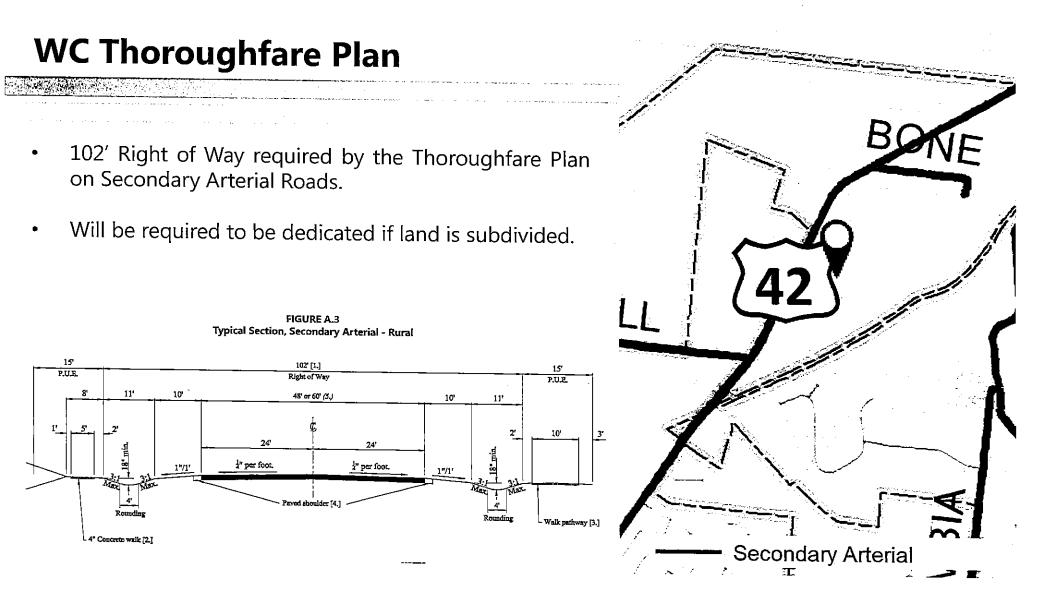


Nearby Non-Residential Uses





Kings Electric Services



ODOT Comments

"Thank you for the information. Once

the property moves forward with the

banquet facility and cabins, the property owners will need to provide ODOT with a traffic study base on what is being proposing for the property. I will be the point of contact when they are ready." Cameron,

Thank you for the information. Once the property moves forward with the banquet facility and cabins, the property owners will need to provide ODOT with a traffic study base on what is being proposing for the property. I will be the point of contact when they are ready.

Thanks, Dustin Williams Transportation Technicism 505 S.S.8-Z41 Lebanon..OI./4038 D:513-933-6576 C:513-615-4033 Dustin..williams@dot_chio..cov



المراجعين والمراجع والمتعالية والمتعادية والمتعادية والمتعادية والمتعادية والمتعادية والمتعادية والمتعادية والم

Section 1 – General

The RDJ Community PUD is a 19.9ac Neighborhood Business (B-1) – Planned Unit Development in Union Township, Ohio. The standards of the Warren County Rural Zoning code and B-1 zoning district standards shall apply unless modified by one of the following sections.

Section 2 – Applicability

Development within the RDJ Community PUD shall be governed by these provisions and provisions of the Warren County Rural Zoning Codes, Warren County, OH, which are in effect at the time of issuance of a development permit.

Section 3 – Definition

Unless specified, the definition of all terms shall be the same as the definitions set forth in Warren County Zoning Resolution in effect at the time of the zoning permit application unless modified below.

- 1. Cabin: A small dwelling of 500 sq/ft or less, for temporary recreational use, often with limited amenities.
- 2. Special Events: Events conducted entirely within a temporary structure(s), including open-air tents that are on site for no longer than 4 consecutive days.

New Marine Constant

Section 4 – Allowable Uses Table 1.1 Allowable Uses

P = Permitted Use by Zoning Approval

S = A Permitted Use Subject to BOCC Approval of Site Plan Review

C = Conditional Uses Subject to BZA Approval and Site Plan Approval

Principal Use	Use Review
Single-Family Residential	P
Metal Fabrication/Welding Shop	S
Wedding/Event Center	S
Special Events (3 events per year or less)	P
Special Events (Greater than 3 events per year)	С
Cabins (8 cabins or less)	Р
Cabins (Greater that eight cabins)	С

Accessory Uses	Use Review
Agricultural Storage Building	P
Livestock Shelter	Р
Dock	
Gazebo	P
Pump House	P
Open Space Uses.	Ρ

the second se

Section 5 – Prohibited Use: Uses not listed in Table 1.1 are prohibited.

Section 6 – Use Specific Standards

1. Maximum Number of Single-Family Dwelling (Density): One. Cabins shall not be computed in the calculation of density.

2. Maximum Building Height: 35 feet.

Section 7 – Setbacks and Buffers

- A. Property setbacks along State Route 42: 100 feet with existing berms and vegetation to remain.
- B. Other property boundary setbacks. Min 50' with landscaping and existing vegetation maintained to a minimum level of buffer Type D. No fencing is required.
- A. Invasive plant species, noxious weeds, and dead/diseased vegetation may be removed.

Section 8 – Common Open Space

Common open spaces shall be set aside at a minimum of 30% of the total site. Open space uses may include gazebos, boat docks, trails, amphitheaters, and picnic shelters.

a la grad a state and a state presentation and and

Section 9 – Sidewalks, Pedestrian Connection and Facilities

- A. Sidewalks are not required along SR 42.
- B. Pedestrian Connections to SR 42 from Proposed and exiting buildings are not required.
- C. Bicycle parking is not required on the site.

Section 10 – Parking and Loading Requirements

The Parking area shall comply with Article 3, Chapter 3 of the Warren County Rural Zoning Code that each use complies with the parking standards and may be increased or decreased by Five percent (5%), or 1 space per 4 occupants depending on requirements for a Banquet Facility.

Section 11 – Design Standards

The buildings will be stick build or metal buildings with metal panels, brick and/or stone veneer, siding, rough sawn lumber.

Section 12 – Miscellaneous

- A. A stormwater management plan shall be submitted for the review and approval by the Warren County Engineer's Office prior to PUD Stage 3.
- B. Compliance with the Warren County Soil and Water Conservation District (SWCD) including extra sediment and erosion control measures if deemed necessary by the SWCD.
- C. Compliance with Warren County Water and Sewer Department requirements.
- D. Compliance with Warren County Health Department and OEPA requirements.

and the second second

Section 13 - Project Narrative

The PUD revisions will allow the site to be transformed into a mixture of residential and commercial uses. The project will be completed in multiple phases over multiple years. The existing building is being used as a metal working / welding facility and was recently retrofitted with a new 3 phase electric service to allow for the muchneeded facility expansion. The initial phase of the project will involve construction of the single-family home residence located on the eastern side of property. The next phase will include construction of a 3500 sq. ft. (with ability to expand to 7150 sq. ft.) allowable Wedding/Event Center. The final phase will add to existing building to include an 80'x150' steel building. Additional facilities include cabins, lake pump house, and dock attached to pump house. Site plan is included and labeled as Exhibit A.

Section 14 – Schedule of Development

١.

Development shall commence within 1 year of all final approvals and be built out in approximately 5 years thereafter.

31



PROCLAIM SEPTEMBER 11, 2024 AS "PATRIOT DAY OF SERVICE AND REMEMBRANCE" IN WARREN COUNTY

WHEREAS, on September 11, 2001, our country and the world witnessed the tragic suffering and loss of life from foreign terrorist attacks on American soil; and

WHEREAS, we also witnessed the demonstration of tremendous valor, selfless service and sacrifice by first responders and emergency personnel, including our law enforcement and fire, military and countless other individuals and professions rushing to aid and rescue those harmed in the terrorist attacks; and

WHEREAS, the American people responded to this tragedy with an outpouring of service, goodwill, love and prayer to all who suffered from these attacks by answering the call to serve, rebuild and restore that which was taken; and

WHEREAS, this historic day serves as a time to reflect upon the great sacrifice and loss our Nation experienced from these acts of terror and honor those brave heroes who selflessly gave their lives or were injured in service to others, and to remember the individuals lost in these terrorist attacks and the suffering borne by their families; and

WHEREAS, by their example we know the call to remember is also a call to serve; and

WHEREAS, the people of Warren County with the leadership of our sheriff's office, local police and fire chiefs' associations, military and veterans' services, school districts, Stand2Serve and other community and religious organizations, unite together and remember this day with ceremonies of honor and remembrance for all the courage, service and selfless sacrifice demonstrated on and after this historic day; and

NOW THEREFORE BE IT RESOLVED, by this Board of Warren County Commissioners, that September 11, 2024, be proclaimed as

"PATRIOT DAY OF SERVICE AND REMEMBRANCE"

in Warren County, and hereby recognize this September 11th, and encourage all citizens of Warren County to come together in unity to remember and honor the events of this historic day by attending ceremonies of remembrance and honor, to thank, and show goodwill to our first responders, military, veterans and others who served and continue to serve our Nation with courage, to pray for their protection and safety, to teach our children and our young adults the meaning of this day and that we, as Americans and as a community, answer the call to serve others in meaningful acts of community service across Warren County and thereby strengthen our bonds of peace, love, unity and goodwill to each other as Americans, by joining together in this remembrance.

> IN WITNESS WHEREOF, we hereunto subscribe our names and caused the seal of Warren County to be affixed at Lebanon this 3rd day of September, in the year of our Lord, Two Thousand Twenty-Four.

BOARD OF COUNTY COMMISSIONERS

David G. Young, President

Tom Grossmann

Shannon Jones



This form is to be completed by Department Head/Elected Official requesting authorization to attend an Association Meeting or Convention or Training Seminar/Session sponsored by an Association as required by O.R.C. Section 325.20. Additionally, authorization is required for any training seminar/session held more than 250 miles from county campus;

*NAME OF ATTENDEE: LI		DEPARTMENT: RECORDER	
*POSITION: RECORDER		DATE: AUGUST 29, 2024	
REQUEST FOR AUTHORIZ TO ATTEND THE FOLLOW		VE-NAMED EMPLOYEE/ELECTEI	OFFICIAL
ASSOCIATION MEETING	CONVENTION	ASSOCIATION SPONSORED T SEMINAR/SESSION 🖌	RAINING
TRAINING MORE THAN 250 N	AILES	·	
PURPOSE:	······································		
CONTINUING EDUCATION	4		
LOCATION:			
EMBASST SUITES AIRPOF	RT, 2886 AIRPORT DR	RIVE, COLUMBUS, OH	
DATE(S): SEPTEMBER	18-19, 2024		
TYPE OF TRAVEL: (Check of	one)		
AIRLINE ST	AFF CAR PRIVA	ATE VEHICLE 🖌 OTHER	
LODGING:	\$135		
ESTIMATED COST OF TRIF	P: \$320		
		TO ALL EMPLOYEES ATTENDING ATTEND APPLICABLE SESSIONS	
DEPARTMENT HEAD/ELEC	TED OFFICIAL REON	ESTING AUTHORIZATION:	
	Leb		7-2024
	Signature/T	Title Date	e
BOARD OF COMMISSIONE	RS' APPROVAL:		
	Commissio	oner Date	e
	<u>a : :</u>		
DAMANS AND IN 10: 15 NAME 30 VI 10: 15 NAME 30 VI 10: 15	() Commissio	oner Date	3
DE JOH	Commission		
C. Same	Continues of	ner Date	5
*If additional employees will b Seminar/Session please list nam	e attending the Associations here:	on Meeting, Convention or Training	
]

.



Signature Authorization Form For Accounting Functions

Department:	Facilities	
Three-Character	Department Code: FAC	
Date:	08/21/2024	
Approved by:	Signature of Elected Official or Board of Directors Resolution Attached	
The following er	nployees are authorized for the corresponding accounting responsibility listed below:	

1. Authorized to sign adjustment of receipts, adjustment of expenses, intercounty transfers, project adjustments:

-Trevor Hearn Michele 10st neily

2. Authorized to request Munis user permissions: Comatelle Teopmaer)

AUDAc 005 Revised 2/2022



Signature Authorization Form For Payroll Functions

Department:	Facilities	
Three-Character I	Department Code: FAC	
Date:	08/21/24	
Approved by:	Signature of Elected Official or Board of Directors Resolution Attached	
The following em	ployees are authorized for the corresponding payroll responsibility listed below:	

1. Authorized to sign payroll vouchers and vacation/sick leave pay out form:

Trevor Hearn Learne Day (Leanne Day) michelle Tectmica.

AUDPr 008 Revised 2/2022



This form is to be completed by Department Head/Elected Official requesting authorization to attend an Association Meeting or Convention or Training Seminar/Session sponsored by an Association as required by O.R.C. Section 325.20. Additionally, authorization is required for any training seminar/session held more than 250 miles from county campus;

*NAME OF ATTENDE	E: KRYSTAL POWELL	DEPARTMENT: B	0000
*POSITION: CLERK		DATE: 8/26/24	
REQUEST FOR AUTH TO ATTEND THE FOL		ABOVE-NAMED EMPLO	YEE/ELECTED OFFICIAL
ASSOCIATION MEETING	G CONVENTION	ASSOCIATION SEMINAR/SES	SPONSORED TRAINING
TRAINING MORE THAN	250 MILES	SEAMA AND ES	
PURPOSE: 2024 FISCAL OFFICE			
2024 FISCAL OFFICE	RTRAINING		
LOCATION:			
MIAMISBURG, OHIO			
DATE(S): 10/16/24			
TYPE OF TRAVEL: (C	heck one)		
AIRLINE	STAFF CAR P	PRIVATE VEHICLE	OTHER
LODGING:	<u>N/A</u>		
ESTIMATED COST OF	TRIP: \$100		
		/EN TO ALL EMPLOYEE 4 TO ATTEND APPLICAE	
DEPARTMENT HEAD	ELECTED OFFICIAL R	EQUESTING AUTHORIZ	ATION:
	K	upto Pave	10 8-29.24
	Signa	ture/Title	Date
BOARD OF COMMISS	IONERS' APPROVAL:		
	Comm	nissioner	Date
	Comm	nissioner	Date
	Comn	nissioner	Date
*If additional employees		ociation Meeting, Conventio	on or Training
	ist names and positions he		



This form is to be completed by Department Head/Elected Official requesting authorization to attend an Association Meeting or Convention or Training Seminar/Session sponsored by an Association as required by O.R.C. Section 325.20. Additionally, authorization is required for any training seminar/session held more than 250 miles from county campus;

*NAME OF ATTENDEE: Tayler	Bishop	DEPARTMENT: Water and S	ewer
*POSITION: Wastewater Treatr	ment Super	DATE: 08/22/2024	
REQUEST FOR AUTHORIZATI TO ATTEND THE FOLLOWING		OVE-NAMED EMPLOYEE/ELECT	ED OFFICIAL
ASSOCIATION MEETING TRAINING MORE THAN 250 MILE	CONVENTION	ASSOCIATION SPONSORE SEMINAR/SESSION 🖌	D TRAINING
PURPOSE:			
Training seminar to receive Ohi	o EPA Contact Ho	ours	
LOCATION:			
Roberts Center, Wilmington Oh	io		
DATE(S): 10/9/2024		······	
TYPE OF TRAVEL: (Check one)			
AIRLINE STAFF	CAR 🖌 PRIV	ATE VEHICLE OTHER	
LODGING:	<u>N/A</u>	, <u>, , , , , , , , , , , , , , , , </u>	
ESTIMATED COST OF TRIP:	\$190.00		
		TO ALL EMPLOYEES ATTENDI DATTEND APPLICABLE SESSIO	
DEPARTMENT HEAD/ELECTE	D OFFICIAL REQU	JESTING AUTHORIZATION:	
	(1.	my Bruch 8/2	23/24
	Signature	/Title I	Date
BOARD OF COMMISSIONERS'	APPROVAL:		
	Commissi	ioner I	Date
She CO HAMAND	Commissi	ioner I	Date
80 :0 MA 95 SUA 820%	Commissi		Date
*If additional employees will be att Seminar/Session please list names a	ending the Associat	tion Meeting, Convention or Trainin	g



This form is to be completed by Department Head/Elected Official requesting authorization to attend an Association Meeting or Convention or Training Seminar/Session sponsored by an Association as required by O.R.C. Section 325.20. Additionally, authorization is required for any training seminar/session held more than 250 miles from county campus;

*NAME OF ATTENDEE: Nich	olas Vearil	DEPARTMENT	C: Water and S	Sewer
*POSITION: Water Treatment	Operator 1	DATE: 8/26/20	024	
REQUEST FOR AUTHORIZAT TO ATTEND THE FOLLOWIN	ION FOR THE ABO	VE-NAMED EMP	LOYEE/ELEC	TED OFFICIAL
ASSOCIATION MEETING	CONVENTION		ION SPONSORI SESSION 🖌	ED TRAINING
TRAINING MORE THAN 250 MIL	ES	JEWIIVAR		
PURPOSE:				
Contact hours for license				
LOCATION:	·	-		
Webinar				
DATE(S): 10/31/2024	<u>_</u>			
TYPE OF TRAVEL: (Check one)			
·		ATE VEHICLE	OTHER	
LODGING:	N/A	_		
ESTIMATED COST OF TRIP:	\$195.00			
CERTIFY THAT DIRECTION FUNCTION, THAT IT IS EXPE				
DEPARTMENT HEAD/ELECTH	ED OFFICIAL REQU	ESTING AUTHOR	RIZATION:	
	_ Chr	N BMW/h		3/28/24
	Signature/	Fitle		Ďate
BOARD OF COMMISSIONERS	' APPROVAL:			
	Commissio	oner		Date
(6641). 2014年月	SEIMMOS <mark>Commissic</mark> HPNNM	oner]	Date
82 :S 11d	82 DAA <u>Commissio</u>	ner]	Date
If additional employees will be a	ttending the Association	on Meeting, Conve	ntion or Trainir	g
Seminar/Session please list in mes	and positions here:		_; _,	